

Trail Planning Efforts

- Regional Focus:
 - Cuyahoga Greenways Plan
 - Cuyahoga Greenway Partners
- Eastside Focus:
 - Eastside Lakefront Greenway Plan
 - Eastside Greenway Plan



- Downtown Cleveland Transportation Study
- Regional Lakefront Transportation Connections Study
- Metroparks Transportation Connections Study









Completed 2019

- Countywide Trail & Bikeway Plan
- 30+ communities participated
- Incorporated Eastside Greenway Plan (2016)

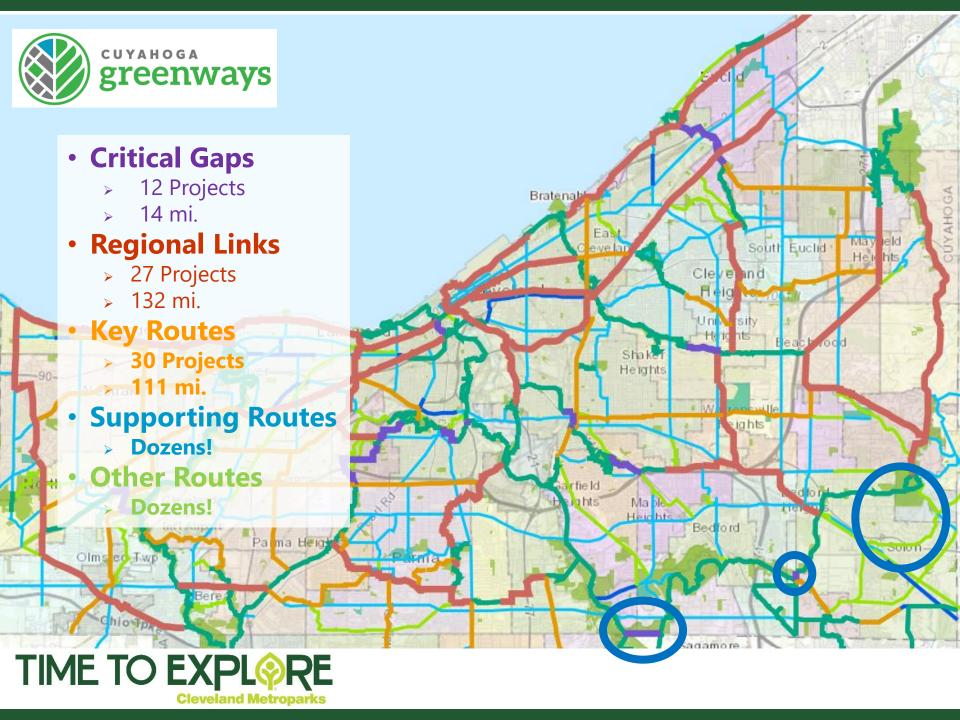
Columbia Twp

Strongsville

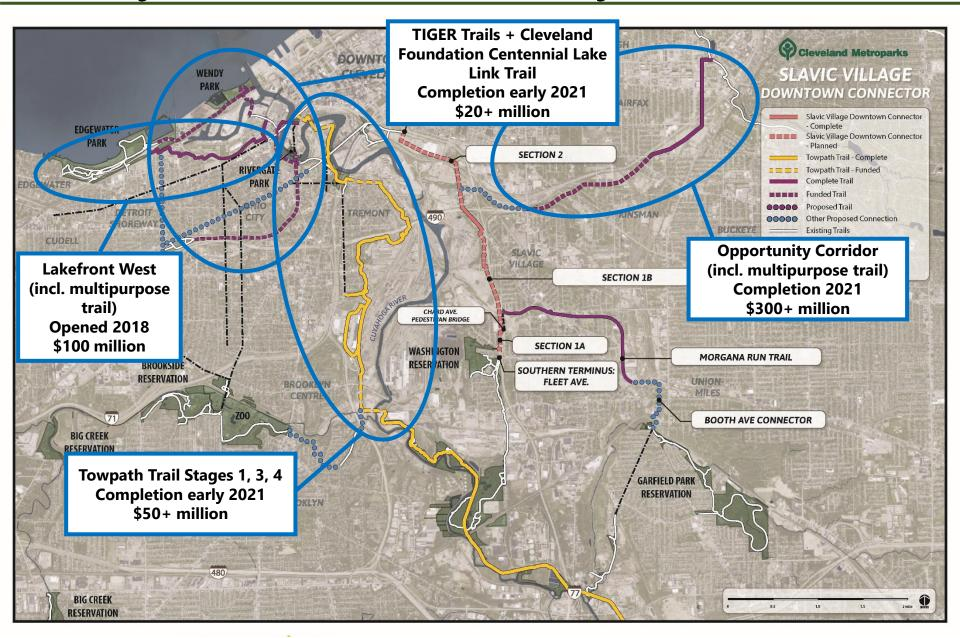
Macedonia

winsburg

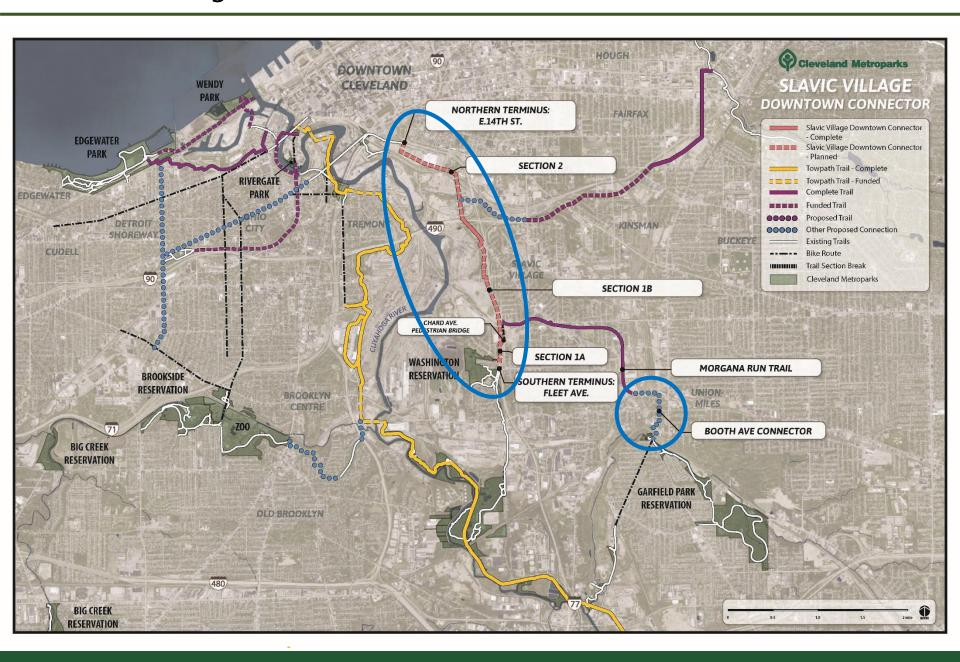


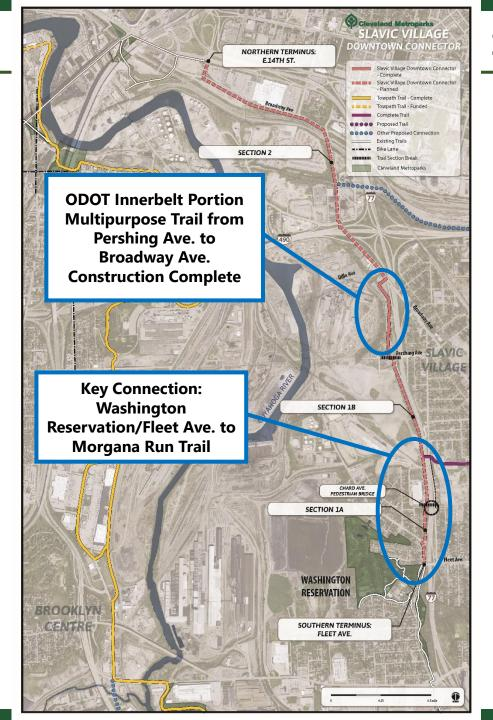


Major Cleveland Trail Projects



Slavic Village Downtown Connector & Booth Ave. Connector






SV Downtown Connector




- Alternatives Evaluation Report for adjacent I-77 shoulder widening and drainage project now due Nov. 2020
- \$200,000 City of Cleveland funding for preliminary engineering Fleet Ave. to Pershing Ave. \$350,000 in detailed design funding committed
- \$1,500,000 in NOACA Transportation
 Alternatives Program construction funding
- \$50,000 Cleveland Metroparks Commitment to towards design










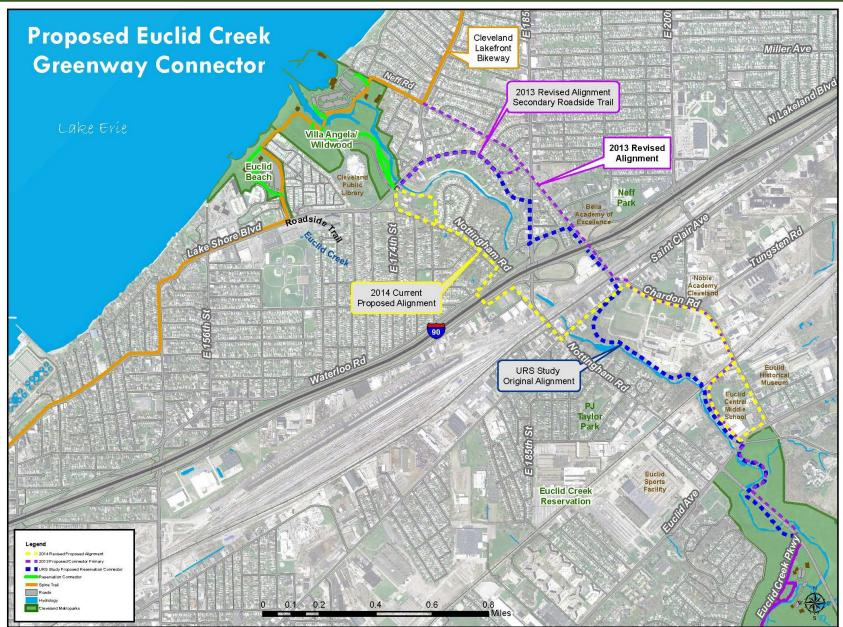




Potential

Rails To Trails Morgana Run Trail Extension Study

Euclid Creek Greenway



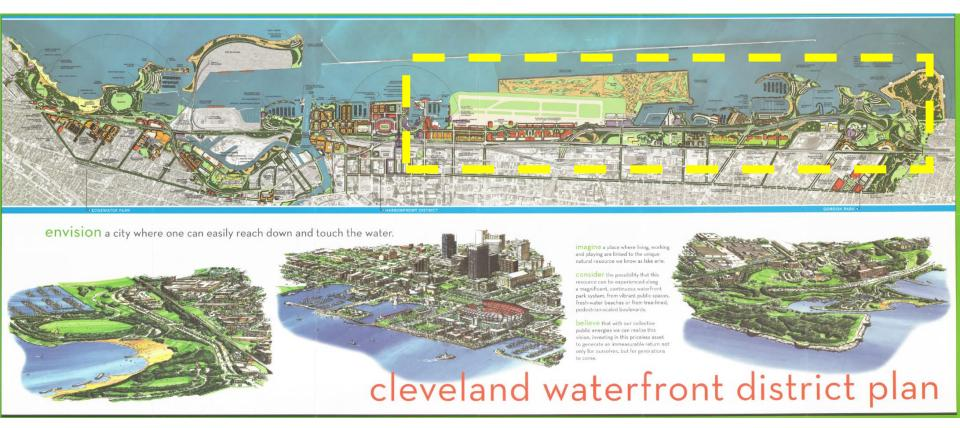
 $\mathsf{T}\mathsf{I}$

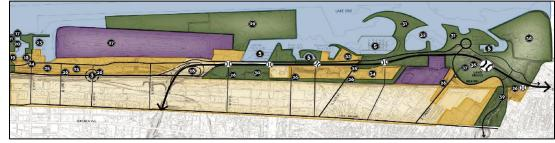
Euclid Creek Greenway





City of Cleveland Waterfront District Plan - 2004







Lakefront Greenway & Downtown Connector Study - 2015












North Marginal Trail – E. 9th to E. 55th St.











Cuyahoga Greenways Plan - Lakefront Greenway

