

Presenter: Michael Wells USFWS Avian Radar Team: Jeff Gosse, Kevin Heist, Nathan Rathbun, Erik Olson, Beth Rigby

www.fws.gov/radar



Migration Routes and Timing

















• Horizontal (HSR) view



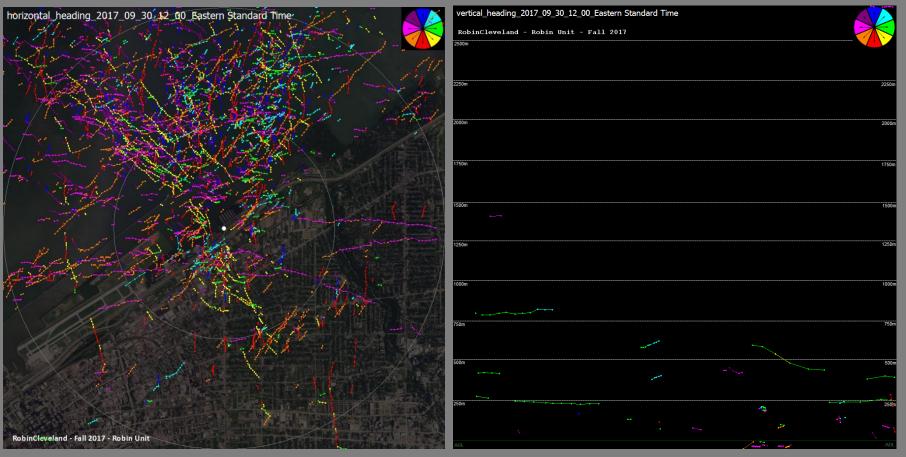
• Vertical (VSR) view











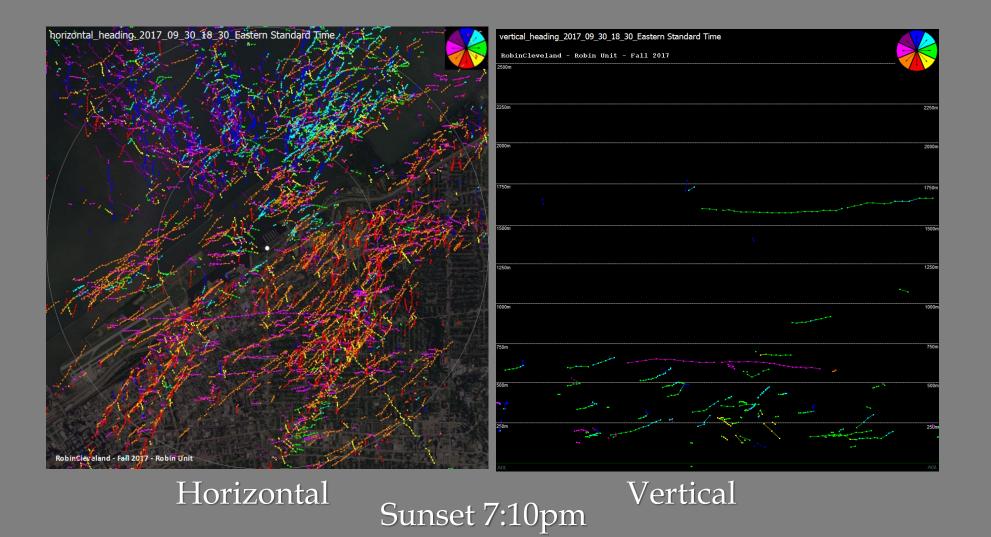
Horizontal

Vertical



Migration Example 7:30 PM

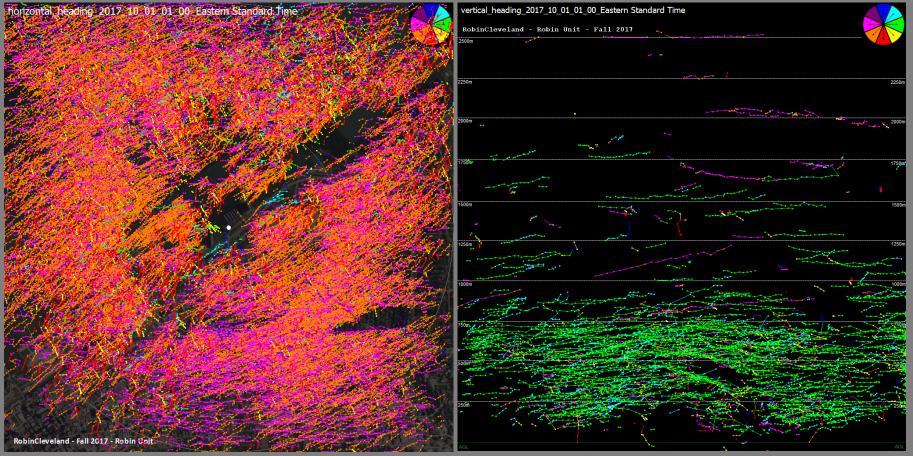






Migration Example: Midnight





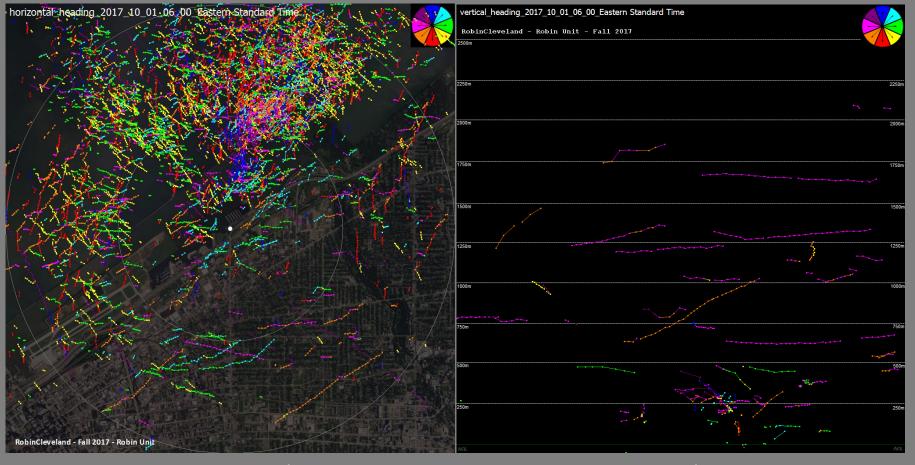
Horizontal

Vertical



Migration Example 7:00am





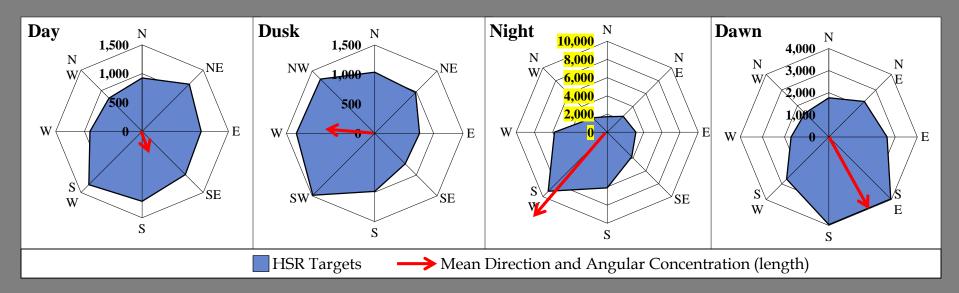
Horizontal

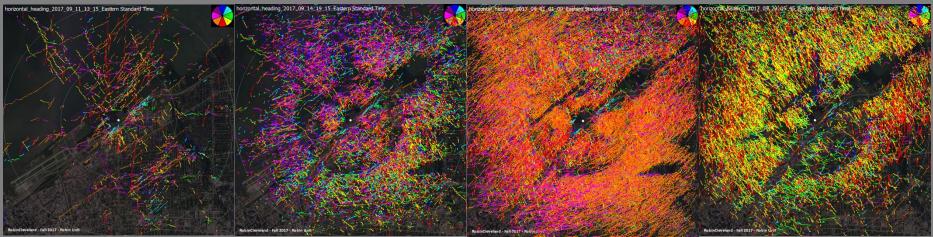
Vertical



Direction of Flight







Day



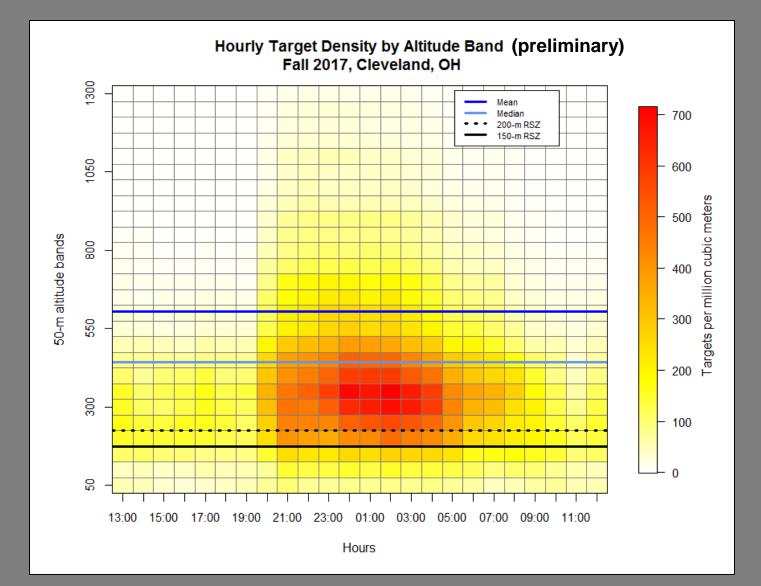








Altitude Distribution









- Migrant Birds and bats are crossing Lake Erie near Cleveland and migrating through the area at apparently very high rates
- Habitat near shore is crucial to migrants coming across the lake
- Urban bird initiatives are important for protected migrants (e.g. coastal & river corridor habitat, lights out initiatives)

FWS Contact info:

Michael Wells Region 3 Office Michael_wells@fws.gov



Megan Seymour Ohio Field Office megan_seymour@fws.gov



www.fws.gov/radar



