



#### **Overview**

#### Planning Precedent

- Cleveland Lakefront Bikeway
- US and State Bicycle Route Designations
- Regional Bicycle Plan
- Cuyahoga Greenways Plan & Cuyahoga Greenway Partners
- Cuyahoga County Lakefront Public Access Plan (underway)
- NOACA Lakefront Connectivity Plan (underway)

#### Safety & Policies

- Vision Zero
- Complete & Green Streets

#### Bicycle & Pedestrian Facilities – Existing & Planned

- Cleveland Metroparks
- West Side

#### Lake Avenue Resurfacing Project

- Public Engagement & Feedback
- Partnerships & Proposed Sidewalk Enhancement Project



### Planning Precedent: Cleveland Lakefront Bikeway







### Planning Precedent: US and State Bicycle Routes

US Route 30



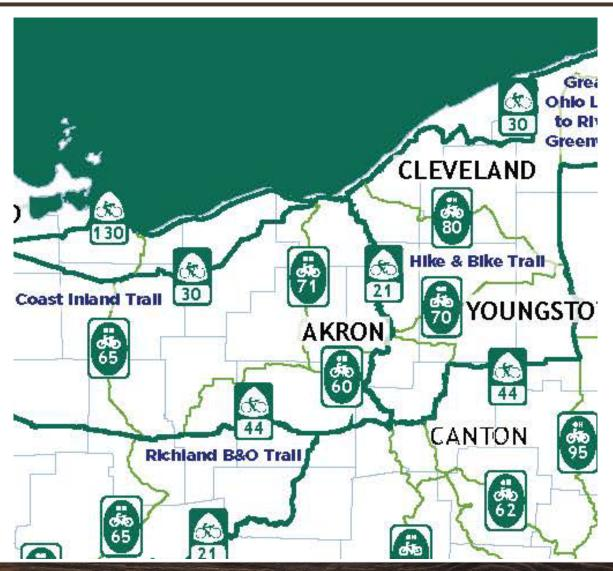
Cleveland Metroparks



## Planning Precedent: US and State Bicycle Routes

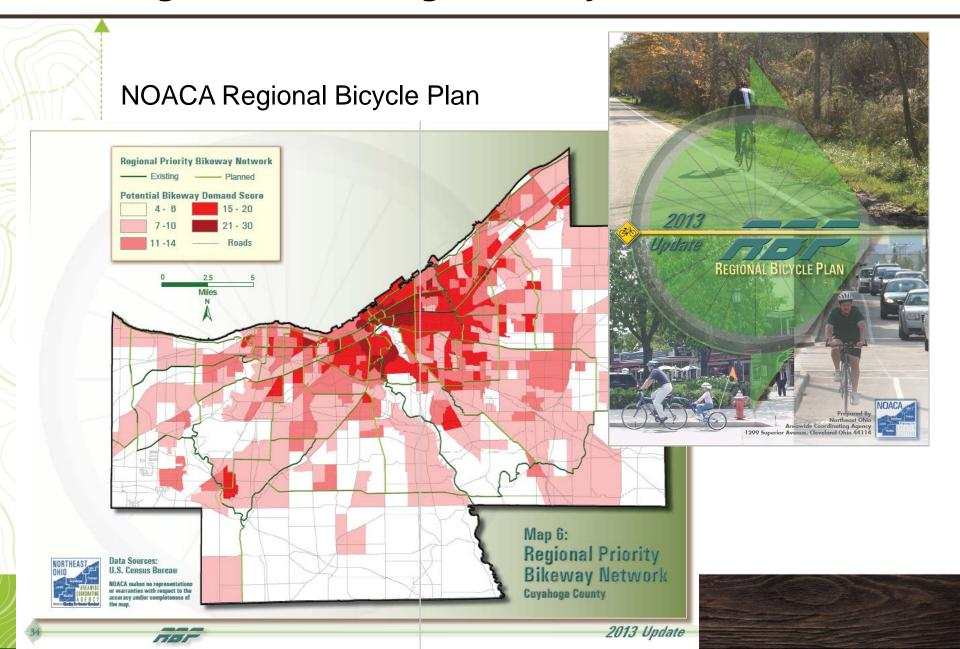
US Route 30







## Planning Precedent: Regional Bicycle Plan



## Planning Precedent: Regional Bicycle Plan

#### Appendix II: Regional Priority Bikeway Network

#### **NOACA** Regional Bicycle Plan

	Segment	Location	Length	Municipality	County	Segment	Location	Length	Municipality	County
	Harvard Ave.	E 55th St. to Broadway Ave.	1.23	Cleveland	Cuyahoga	Ontario St.	Huron Rd. to Carnegie Ave.	0.30	Cleveland	Cuyahoga
	Hayden Ave.	Saint Clair Ave. to Woodworth Rd.	0.21	Cleveland	Cuyahoga	Ontario St.	Superior Ave. to Prospect Ave.	0.15	Cleveland	Cuyahoga
	Hogsback Ln.	Riverside Dr. to Valley Parkway Trail	0.39	Cleveland	Cuyahoga	Pearl Rd.	Memphis Ave. to Brookpark Rd.	1.93	Cleveland	Cuyahoga
	Holmden Ave.	W 14th St. to Towpath Trail	0.32	Cleveland	Cuyahoga	Pearl Rd.	Denison Ave, to Memphis Ave,	0.72	Cleveland	Cuyahoga
	Huron Rd.	E 13th St. to Prospect Ave.	0.16	Cleveland	Cuyahoga	Pearl Rd.	IR 71 to Denison Ave.	0.39	Cleveland	Cuyahoga
	Huron Rd.	Ontario St. to E 4th St.	0.07	Cleveland	Cuyahoga	Prospect Ave.	Huron Rd. to E 22nd St.	0.55	Cleveland	Cuyahoga
	Lake Ave.	West Blvd. to Detroit Ave.	0.82	Cleveland	Cuyahoga	Prospect Ave.	Ontario St. to Huron Rd.	0.39	Cleveland	Cuyahoga
	Lake Ave.	W 117th St. to West Blvd.	0.90	Cleveland	Cuyahoga	Puritas Ave.	W 150th St. to W 140th St.	0.55	Cleveland	Cuyahoga
	Lake Shore Blvd.	E 140th St. to Grovewood Ave.	0.78	Cleveland	Cuyahoga	Rocky River Dr.	Hogsback Ln. to Lorain Ave.	1.59	Cleveland	Cuyahoga
	Lakefront Bikeway	N/A	1.35	Cleveland	Cuyahoga	Sackett Ave.	W 25th St. to Scranton Rd.	0.10	Cleveland	Cuyahoga
	Lakeshore Blvd.	Grovewood Ave. to 185th St.	2.10	Cleveland	Cuyahoga	Saint Clair Ave.	East Blvd. to E 140th St.	2.55	Cleveland	Cuyahoga
	Lanken Ave.	IR 90 to Nottingham Rd.	0.20	Cleveland	Cuyahoga	Saint Claire Ave.	W 9th St. to Ontario St.	0.32	Cleveland	Cuyahoga
	Lee Rd.	Scottsdale Blvd. to Harvard Ave.	0.51	Cleveland	Cuyahoga	Saint Clare Ave.	Ontario St. to W 13th St.	0.56	Cleveland	Cuyahoga
	Lorain Ave.	W 20th St. to Ontario St.	0.92	Cleveland	Cuyahoga	Stokes Blvd.	Cedar Ave. to MLK Dr.	0.63	Cleveland	Cuyahoga
	Lorain Ave.	65th St. to 20th St.	1.80	Cleveland	Cuyahoga	Superior Ave.	E 13th St. to 55th St.	1.95	Cleveland	Cuyahoga
	Lorain Ave.	Rocky River Dr. to W 140th St.	1.42	Cleveland	Cuyahoga	Superior Ave.	Belvoir Blvd. to Upper Valley Dr.	1.26	Cleveland	Cuyahoga
	Lorain Ave.	W 140th St. to 117th St.	1.20	Cleveland	Cuyahoga	Superior Ave.	55th St. to MLK Dr.	1.61	Cleveland	Cuyahoga
	Lorain Ave.	W 117th St. to W 101st St.	0.83	Cleveland	Cuyahoga	Superior Ave.	W 9th St. to Ontario St.	0.32	Cleveland	Cuyahoga
	Lorain Ave.	Denison Ave. to W 65th St.	1.38	Cleveland	Cuyahoga	Towpath Trail	N/A	1.58	Cleveland	Cuyahoga
	Lorain Ave.	Cleveland Corp Limit to Rocky River Dr.	0.45	Cleveland	Cuyahoga	Towpath Trail	N/A	3.61	Cleveland	Cuyahoga
	Madison Ave.	W 117th St. to West Blvd.	0.76	Cleveland	Cuyahoga	Valentine Ave.	Scranton Rd. to W 14th St.	0.21	Cleveland	Cuyahoga
	Memphis Ave.	Newberry Dr. to Pearl Rd.	1.44	Cleveland	Cuyahoga	Valley Parkway Trail	N/A	1.09	Cleveland	Cuyahoga
	Miles Ave.	Broadway Ave to E 116th St.	1.11	Cleveland	Cuyahoga	W 140th St	Lorain Ave. to Puritas Ave.	1.48	Cleveland	Cuyahoga
	Mill Creek Trail	N/A	0.72	Cleveland	Cuyahoga	W 140th St.	Lakewood Heights Blvd. to Lorain Ave.	1.05	Cleveland	Cuyahoga
	MLK Dr.	Superior Ave. to Euclid Ave.	1.47	Cleveland	Cuyahoga	W 14th St.	Valentine Ave. to Holmden Ave.	0.33	Cleveland	Cuyahoga
	MLK Dr.	Cleveland Lakefront Bikeway to East Blvd.	0.36	Cleveland	Cuyahoga	W 159th St.	IR 90 to Edgecliff Ave.	0.39	Cleveland	Cuyahoga
	MLK Dr.	Carnegie Ave, to Cedar Ave.	0.05	Cleveland	Cuyahoga	W 25th St.	Lorain Ave. to IR 71	1.98	Cleveland	Cuyahoga
	MLK Dr.	Saint Clair Ave. to Superior Ave.	0.91	Cleveland	Cuyahoga	W 65th St.	Detroit Ave. to Lorain Ave.	0.65	Cleveland	Cuyahoga
	MLK Dr.	Euclid Ave. to Cedar Ave.	0.33	Cleveland	Cuyahoga	W 9th St.	Saint Clair Ave. to Superior Ave.	0.14	Cleveland	Cuyahoga
	MLK Dr.	East Blvd. to Saint Clair Ave.	0.19	Cleveland	Cuyahoga	West Blvd.	Lake Ave to Madison Ave.	0.80	Cleveland	Cuyahoga
	MLK Dr.	Buckeye Rd. to Aetna Rd.	1.61	Cleveland	Cuyahoga	West Blvd.	Madison Ave. to Lorain Ave.	0.79	Cleveland	Cuyahoga
	MLK Dr.	Stokes Blvd. to Woodland Ave.	0.35	Cleveland	Cuyahoga	Woodland Ave.	E 22nd St. to E 55th St.	1.28	Cleveland	Cuyahoga
	MLK Dr.	Woodland Ave. to Buckeye Rd.	0.53	Cleveland	Cuyahoga	Woodland Ave.	E 55th St. to Buckeye Rd.	1.18	Cleveland	Cuyahoga
	North Marginal Rd.	E 9th St. to E 55th St.	2.67	Cleveland	Cuyahoga	Cedar Rd.	Murray Hill Rd. to Lee Rd.	2.01	Cleveland Heights	Cuyahoga
	Nottingham Rd.	Lankken Ave. to Dille Rd.	0.67	Cleveland	Cuyahoga	Lee Rd.	Cedar Rd. to N Park Blvd.	1.18	Cleveland Heights	Cuyahoga
	Ontario St.	Saint Clair Ave. to Superior Ave.	0.14	Cleveland	Cuyahoga	Lee Rd.	Forest Hills Blvd. to Cedar Rd.	1.58	Cleveland Heights	Cuyahoga



## Planning Precedent: Regional Bicycle Plan

#### Appendix II: Regional Priority Bikeway Network

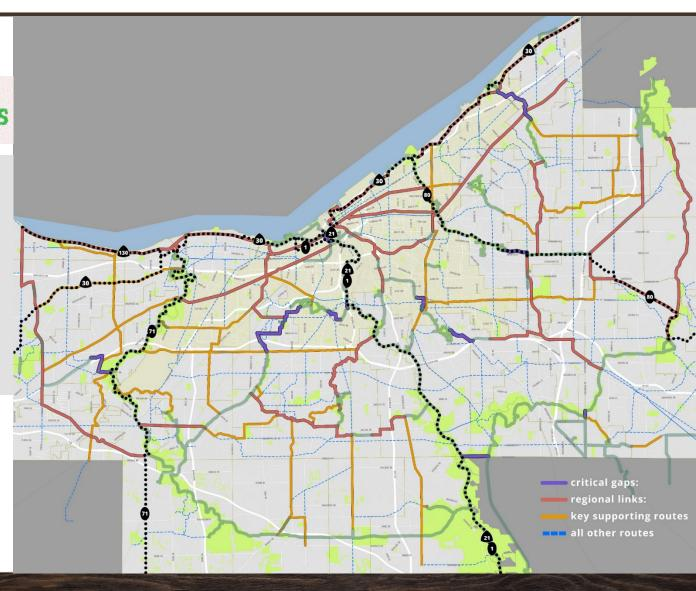
#### NOACA Regional Bicycle Plan

Segment	Location	Length	Municipality	County
Harvard Ave.	E 55th St. to Broadway Ave.	1.23	Cleveland	Cuyahoga
Hayden Ave.	Saint Clair Ave. to Woodworth Rd.	0.21	Cleveland	Cuyahoga
Hogsback Ln.	Riverside Dr. to Valley Parkway Trail	0.39	Cleveland	Cuyahoga
Holmden Ave.	W 14th St. to Towpath Trail	0.32	Cleveland	Cuyahoga
Huron Rd.	E 13th St. to Prospect Ave.	0.16	Cleveland	Cuyahoga
Huron Rd.	Ontario St. to E 4th St.	0.07	Cleveland	Cuyahoga
Lake Ave.	West Blvd. to Detroit Ave.	0.82	Cleveland	Cuyahoga
Lake Ave.	W 117th St. to West Blvd.	0.90	Cleveland	Cuyahoga
Lake Shore Blvd.	E 140th St. to Grovewood Ave.	0.78	Cleveland	Cuyahoga
Lakefront Bikeway	N/A	1.35	Cleveland	Cuyahoga
Lakeshore Blvd.	Grovewood Ave. to 185th St.	2.10	Cleveland	Cuyahoga
Lanken Ave.	IR 90 to Nottingham Rd.	0.20	Cleveland	Cuyahoga
Lee Rd.	Scottsdale Blvd. to Harvard Ave.	0.51	Cleveland	Cuyahoga
Lorain Ave.	W 20th St. to Ontario St.	0.92	Cleveland	Cuyahoga
Lorain Ave.	65th St. to 20th St.	1.80	Cleveland	Cuyahoga
Lorain Ave.	Rocky River Dr. to W 140th St.	1.42	Cleveland	Cuyahoga
Lorain Ave.	W 140th St. to 117th St.	1.20	Cleveland	Cuyahoga
Lorain Ave.	W 117th St. to W 101st St.	0.83	Cleveland	Cuyahoga
Lorain Ave.	Denison Ave. to W 65th St.	1.38	Cleveland	Cuyahoga
Lorain Ave.	Cleveland Corp Limit to Rocky River Dr.	0.45	Cleveland	Cuyahoga
Madison Ave.	W 117th St. to West Blvd.	0.76	Cleveland	Cuyahoga
Momobio Aug	Maudiania Dr. to Bood Dd	1.44	Chunland	Cumbana

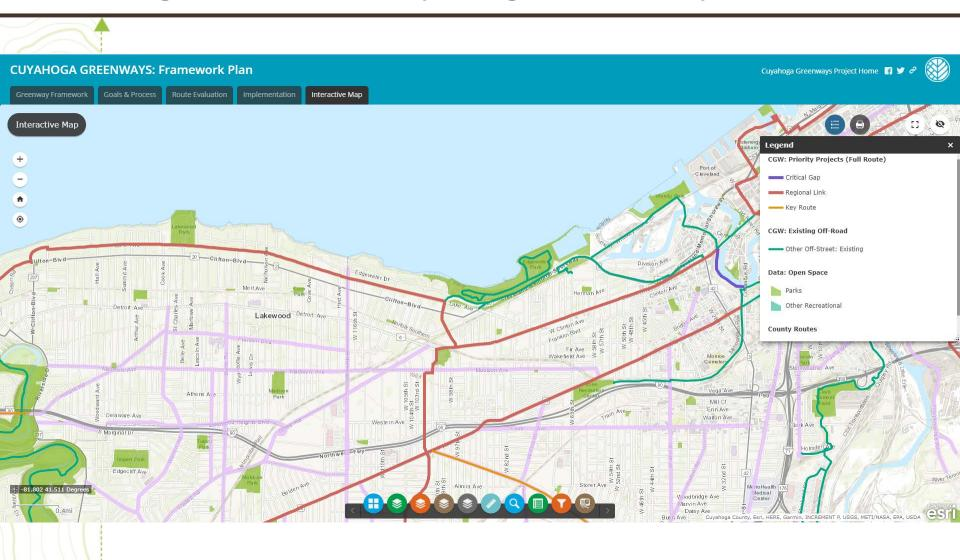




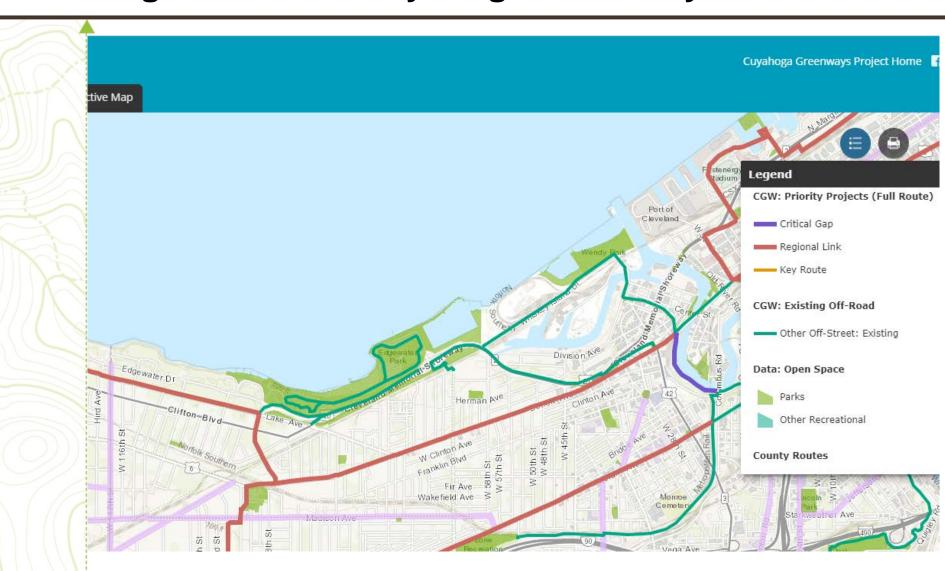
- Critical Gaps
  - > 12 Projects (14 mi.)
- Regional Links
  - > 27 Projects (132 mi.)
- Key Routes
  - > 30 Projects (111 mi.)
- Supporting Routes
  - > > 350 mi.



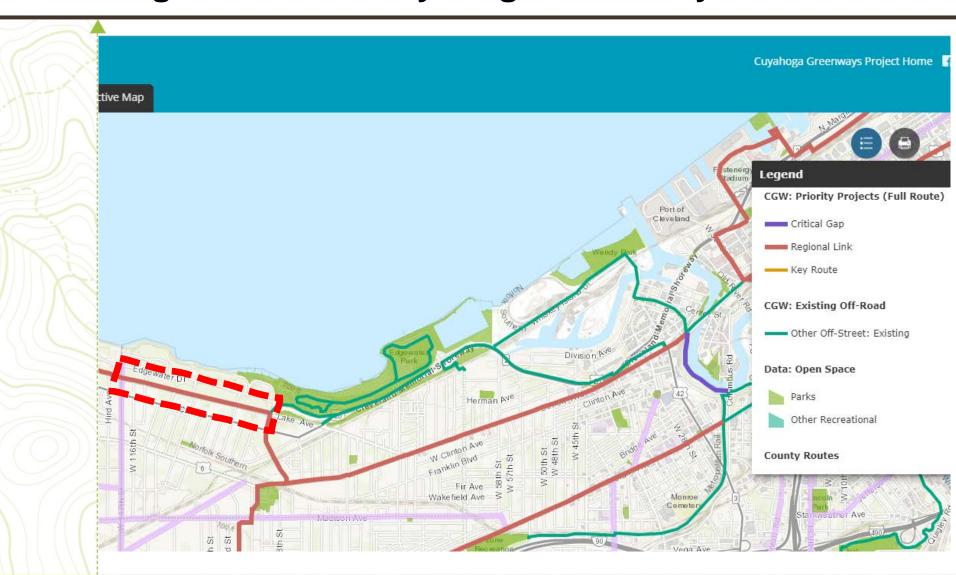












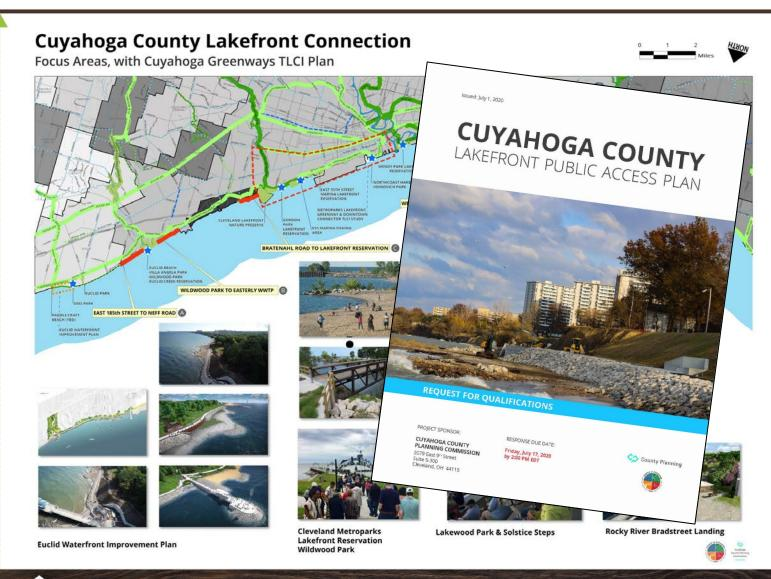


#### Planning Precedent: Cuyahoga County Lakefront Public Access Plan





#### Planning Precedent: Cuyahoga County Lakefront Public Access Plan





# INTRODUCTION

This year NOACA focused its Planning Studies program on projects that promote regional benefit.

- The Regional Lakefront Transportation Connections TLCI Plan will (partnering with all Cities along the lakefront in Cuyahoga, Lake and Lorain Counties):
- Improve access to Lake Erie for all users from the surrounding counties
- Strengthen transportation to and along the lakefront corridor throughout the region and;
- Evaluate appropriate locations for regional development;
- Identify areas of environmental concern throughout the region;
- Synch all lakefront plans into one master regional plan;
- Expand on the Lorain County Lakefront Connectivity TLCI

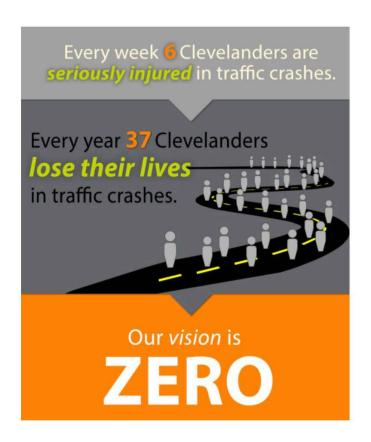




### **Safety & Policies: Vision Zero**









### **Safety & Policies: Vision Zero**

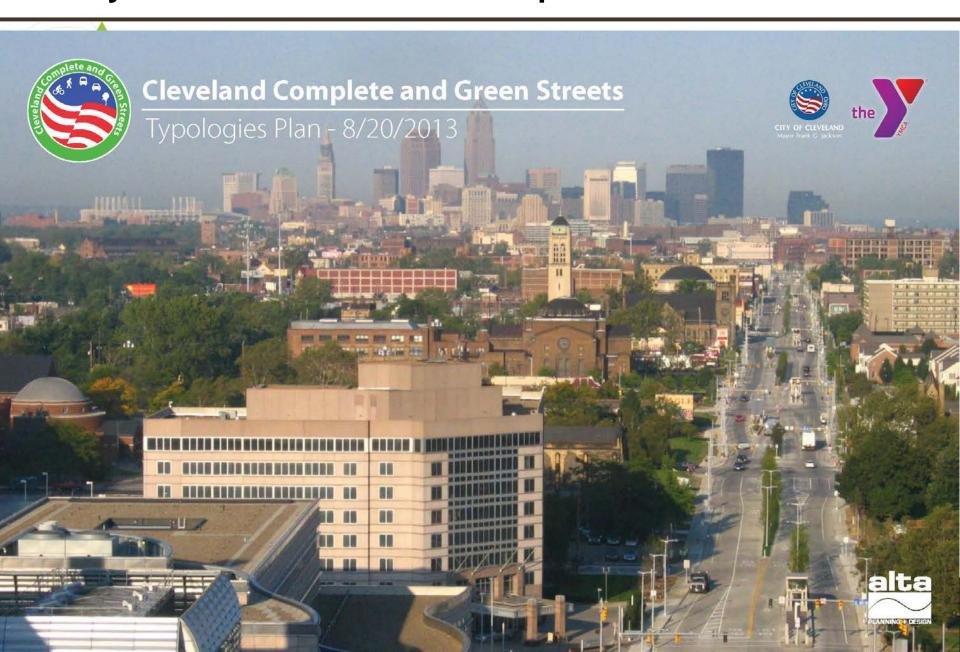








### Safety & Policies: Cleveland Complete and Green Streets



## Safety & Policies: NOACA Complete & Green Streets

# RESOLUTION NO. 2020-026 COMPLETE AND GREEN STREETS POLICY

NOACA Board of Directors
June 12, 2020





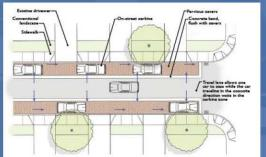


### Safety & Policies: NOACA Complete & Green Streets

# **BACKGROUND**

**Benefits of Complete and Green Streets** 

- Increase Safety
- Improve Health
- Improve Air Quality
- Improve Water Quality
- Economic Revitalization
- Lower Transportation Costs
- Create Livable Communities
- Create Equity
- Reduce Traffic Congestion



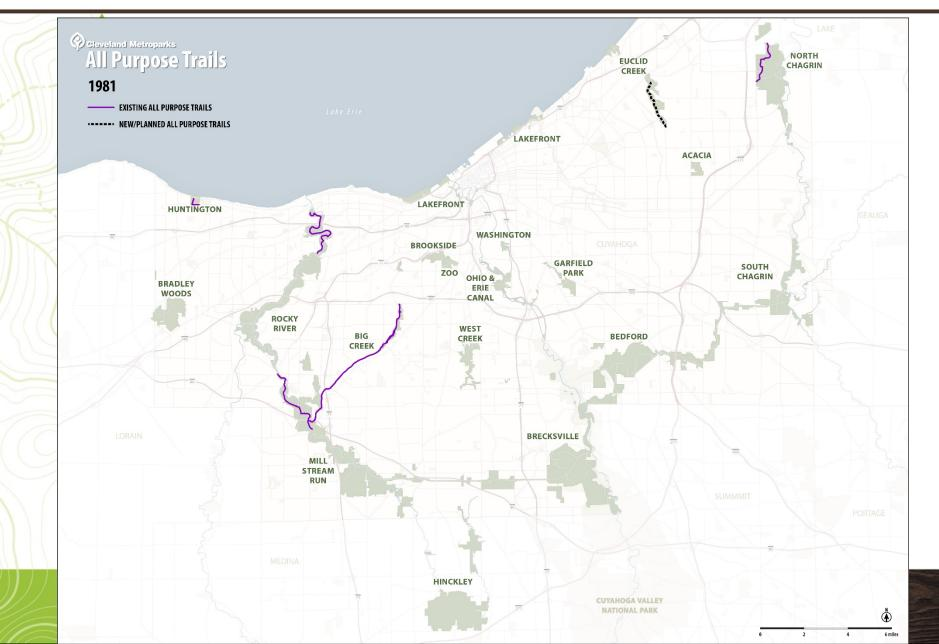


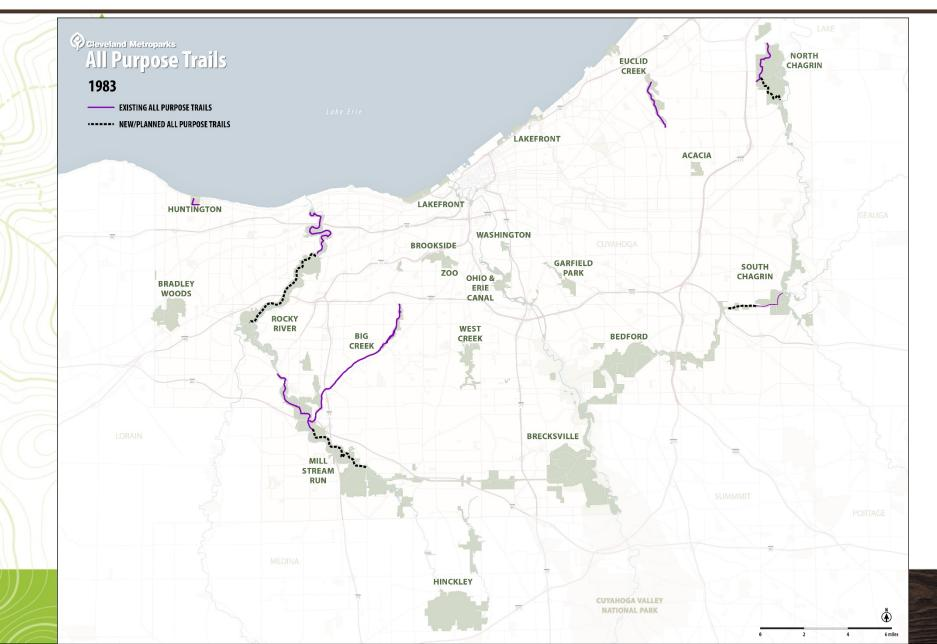


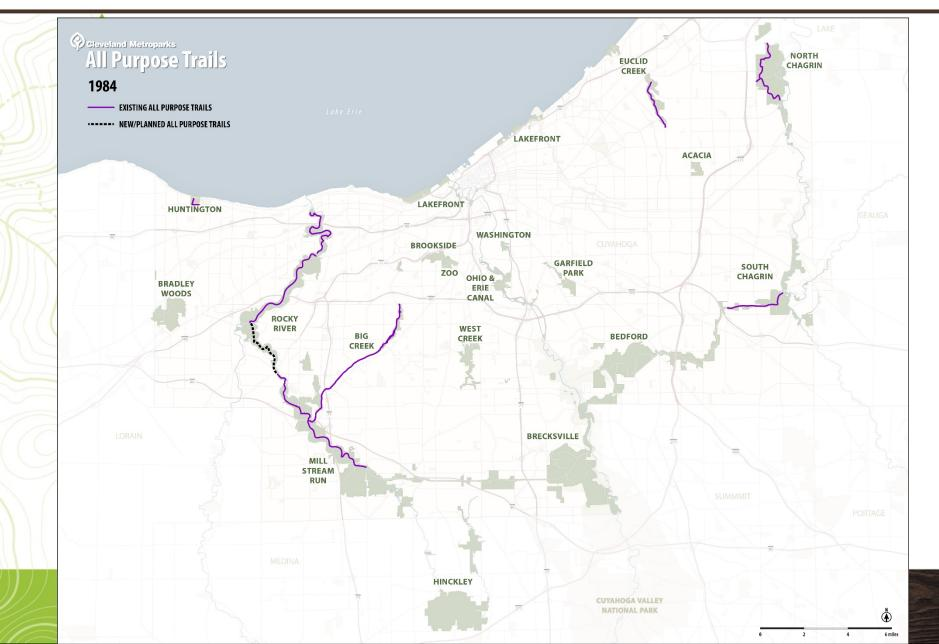


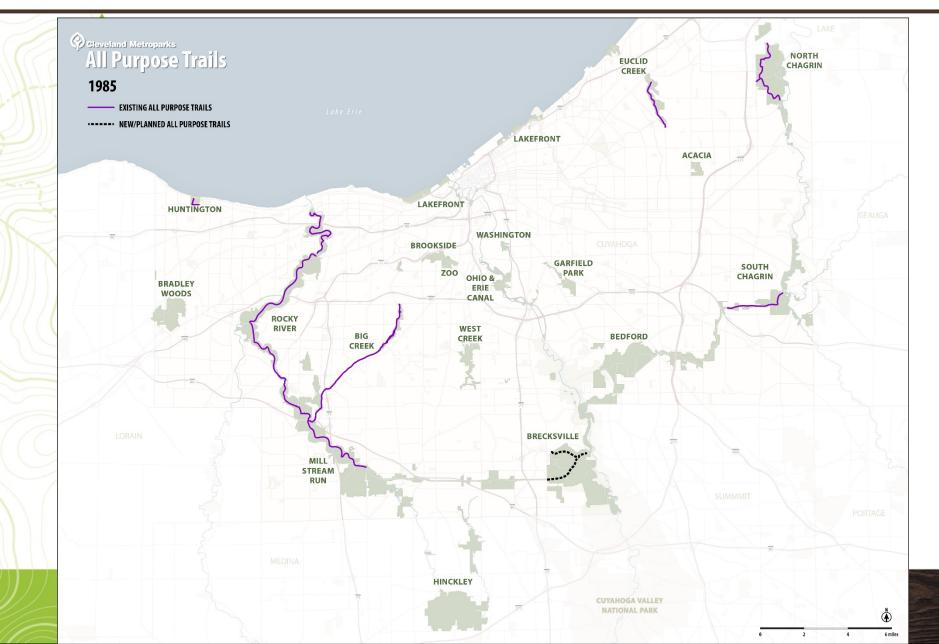


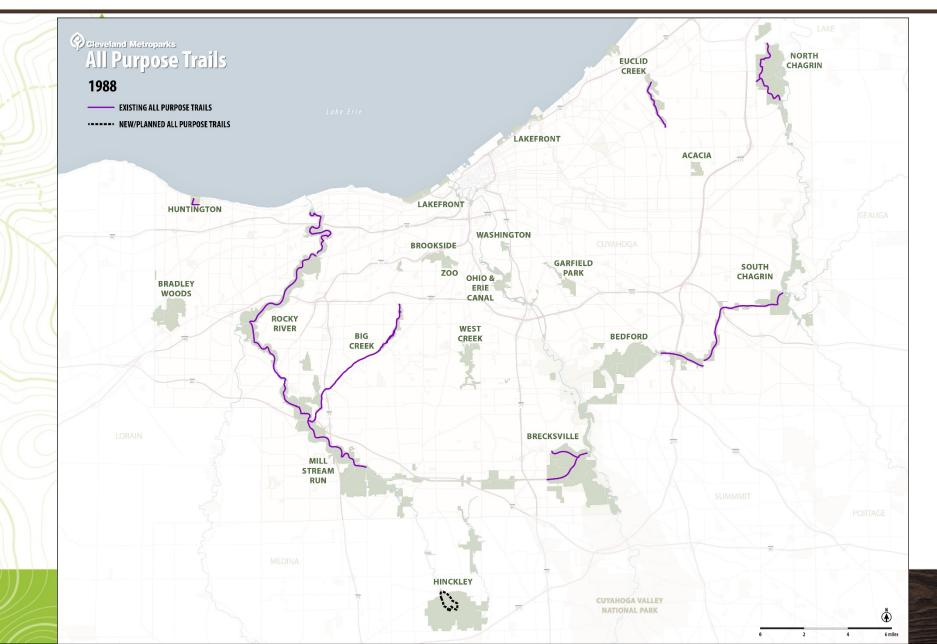


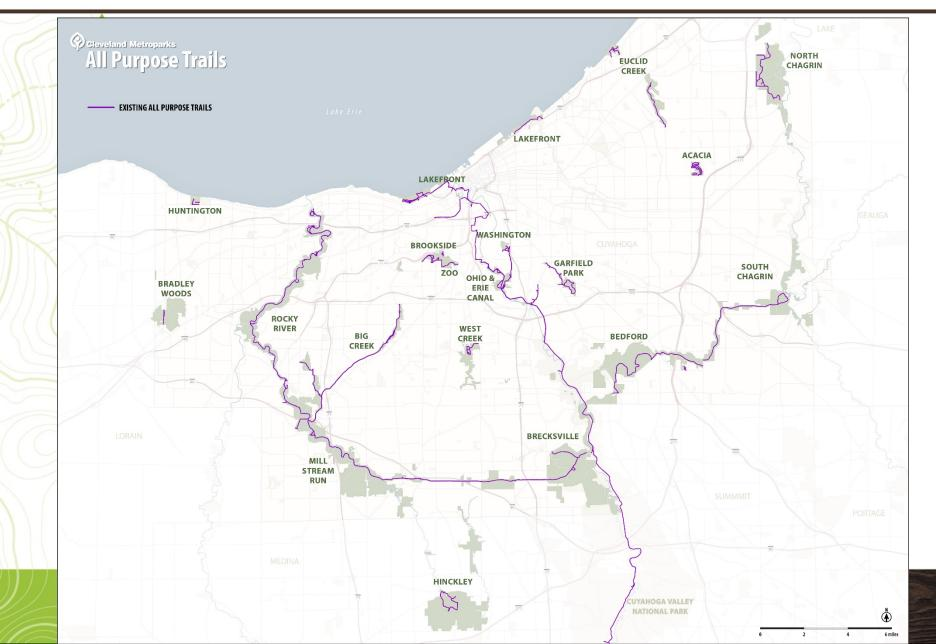


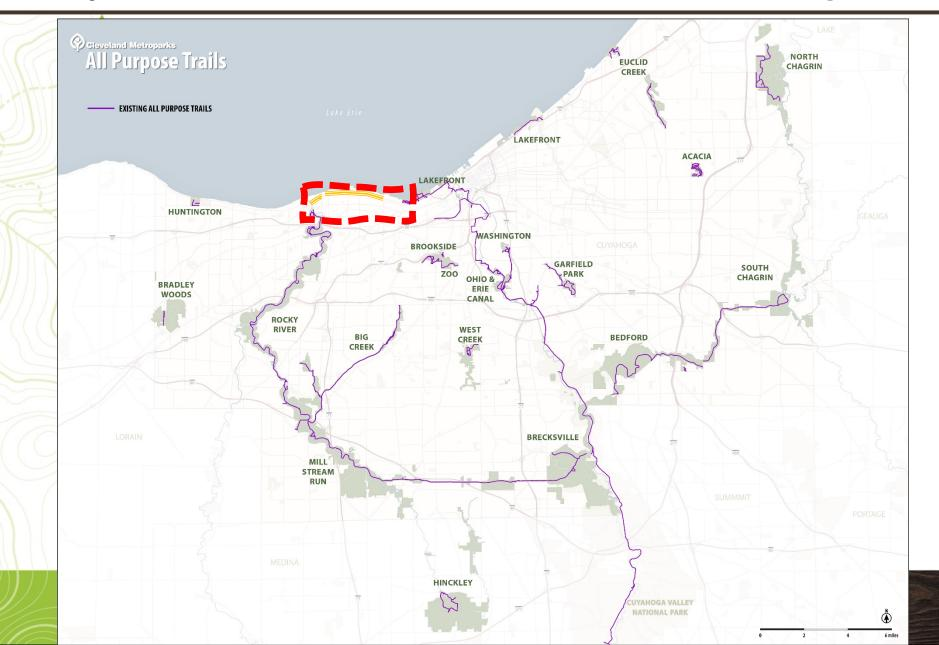


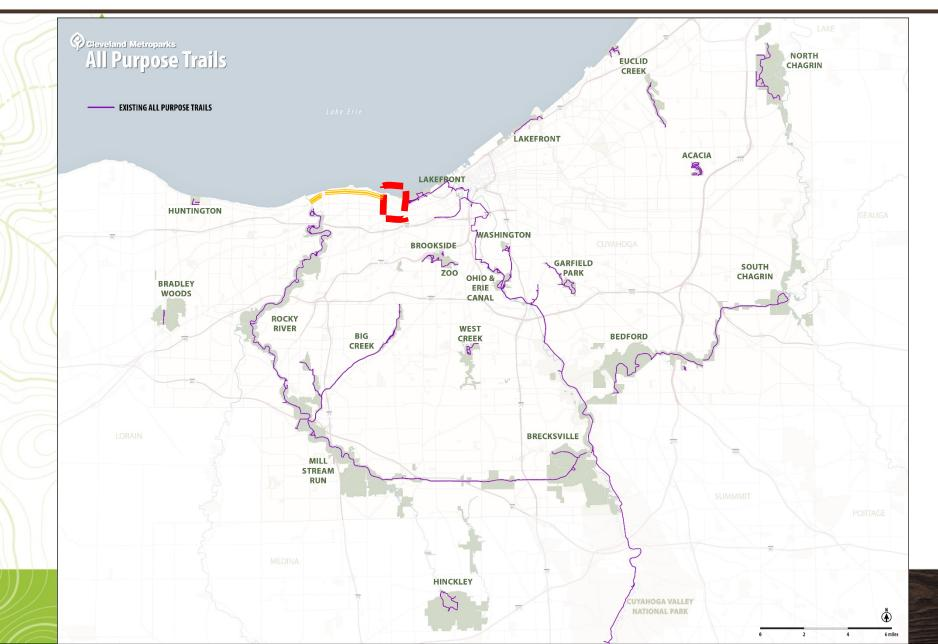




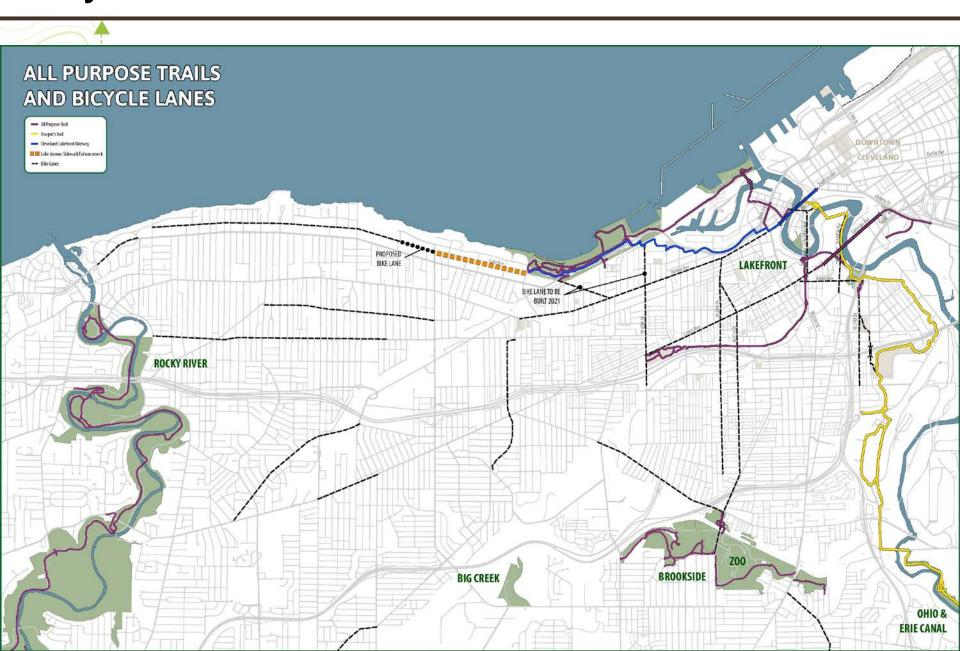








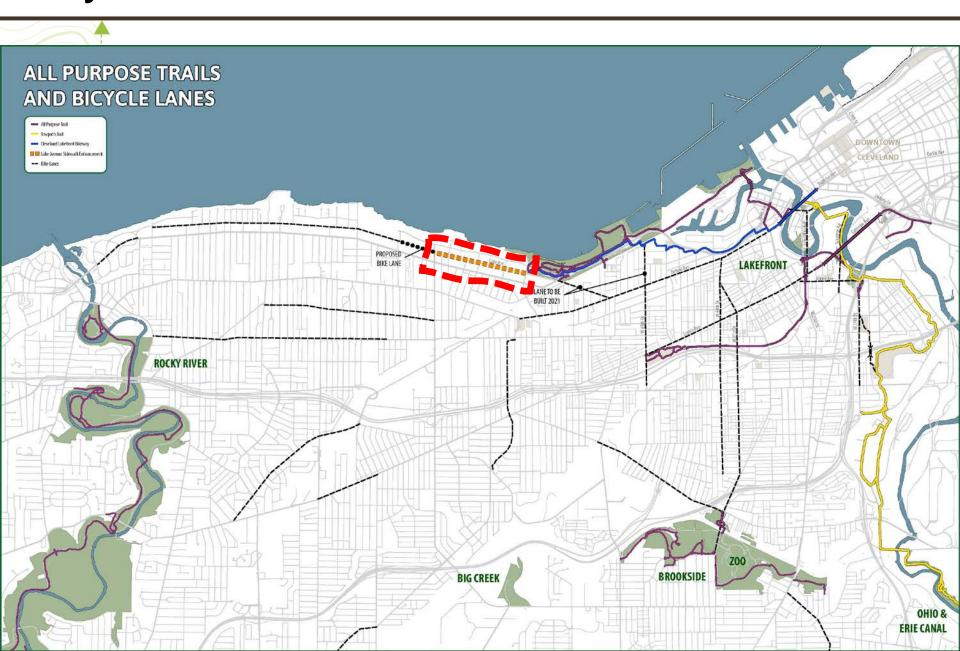
# **Bicycle & Pedestrian Facilities: West Side**



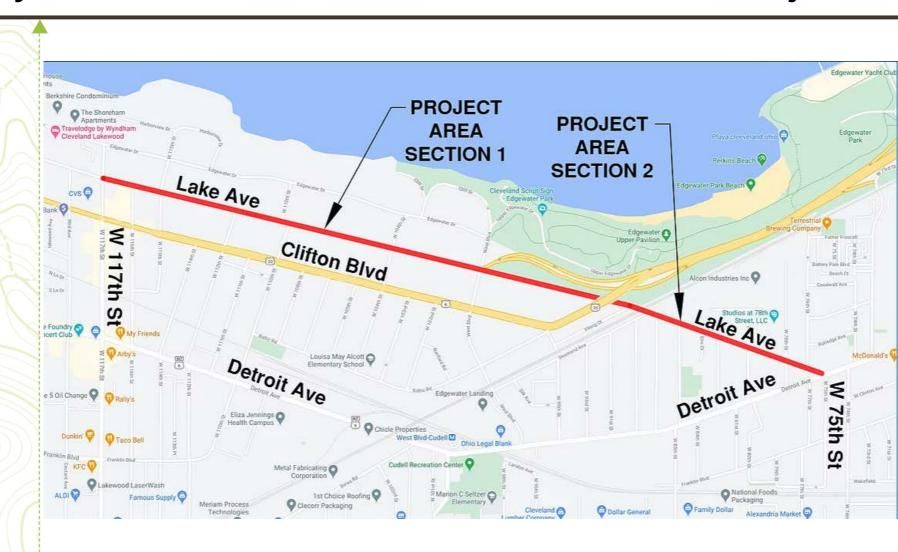
# **Bicycle & Pedestrian**



# **Bicycle & Pedestrian Facilities: West Side**

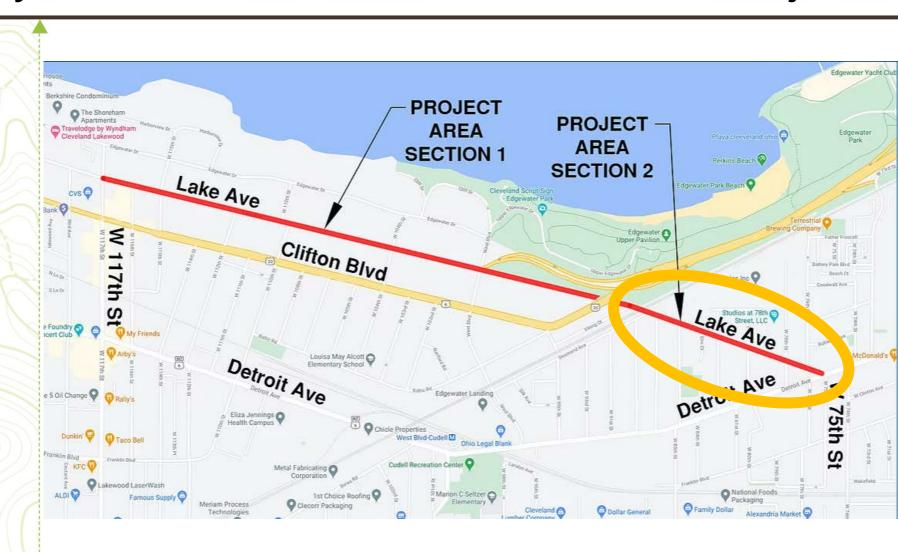


## City of Cleveland: Lake Avenue Rehabilitation Project





## City of Cleveland: Lake Avenue Rehabilitation Project





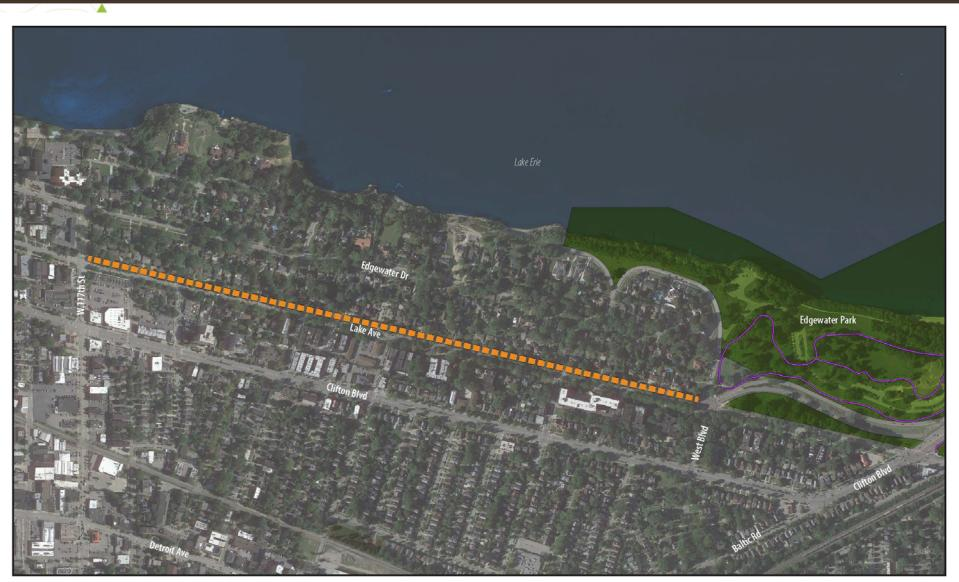
## City of Cleveland: Lake Avenue Rehabilitation Project

- City's public engagement process 12/7/2020 1/9/2021
- 160+ Individuals Provided Public Comments
- 1. Where and how will parking be changed from the current locations?
- 2. Why are there no bicycle facilities in the plans from W. 117th Street to Clifton Blvd.?

"I ride my bike on this route daily as a part of my commute. Please make the bike lanes protected for the length of Lake Ave., from 117th to Detroit."

"For continuity and safety, I'd like to see better accommodations for cyclists between Clifton and W.117 on Lake Ave. ...what about an off-road path on the north side of Lake?"





LAKE AVENUE SIDEWALK ENHANCEMENT - PLAN VIEW





Existing typical section, looking east: 5' sidewalk, 26' treelawn, large trees on both sides of the sidewalk

**CLEVELAND METROPARKS** 








Rendering





Rendering



#### **Project Facts**

- Replace existing sidewalk with 8-10' concrete sidewalk on north side of Lake Ave
- W. 117<sup>th</sup> to West Boulevard (.9 mi)
- West Boulevard to Clifton could be added (.28 mi)
- Cleveland Metroparks responsible for regular and capital maintenance
- \$690,000 project cost provided by City of Cleveland via Cuyahoga County participation in Lake Ave Rehabilitation Project (local match)
- Special considerations given to existing mature trees
- Project will be implemented separately from City's repaving project



#### Lake Avenue: Sidewalk Enhancement Opportunity Next Steps

#### Public Engagement Process

- Homeowner Association Briefing
- Focused Neighborhood Meetings
  - Meet block by block
- City Council Coordination
- Neighborhood Meeting (Virtual Webinar Style)





