

Perkins Circle Lot Reconfigure pavement and add stormwater features

• Provide overlook and improve pedestrian circulation Enhance trailhead Consider Kayak chute at steps

West Blvd Park Entrance Reduce pavement and simplify intersection • Add pollinator habitat at hillside

West Blvd Extend all purpose trail south Lake Erie

Proposed Lindsey Family Play Space Construct proposed play area in 2020 Adapt paths and seating areas as needed

Script Cleveland Sign Link to circle lot with APT Add pavement at sign to reduce maintenance

Beach Add trail or boardwalk along beach, including drainage improvements at junction with APT Improve Bluff/Beach trail connection with switchback and stairs and Perkins Circle Lot

Parking and Circulation

Add cul-de-sac at main drive

playground

options

Include educational signs

Grand Staircase

• Create grand staircase to connect the two park areas • Include landings with benches and viewing areas

Perkins Stable

Secure with fencing

South of Edgewater Parkway Add habitat and reduce mowed areas Encourage pedestrian use Improve crosswalk markings Support community efforts to improve Lake Avenue and add bike lanes

Baltic Rd

Ø

100 2 Scale in feet

 \bigcirc Cleveland Metroparks

Lakefront Reservation Upper Edgewater Park Master Plan December 2019

Restroom and Maintenance Satellite · Add fencing/landscaping to demarcate maintenance area Consider concession cart

K.

Bike and Pedestrian Tunnel/Lake Ave Improve lighting

2



Edgewater Park General Notes Develop Landscape Master Plan to guide long term plantings • Supplement bluff forest and vegetation Plant next-generation legacy trees • Expand sand dunes as possible • Add trees to parking lots • With partners, explore long-term potential to add shoreline buffer habitat areas Continue to implement green infrastructure overlay plan Promote non-vehicular access, particulary for events (single occupant or any) Consider charging for event parking Improve awareness of transit and bike and pedestrian access Monitor safety improvements made by ODOT along Edgewater Parkway and Cleveland Lakefront Bikeway Pier Concession and Restrooms Renovate restrooms Phase out concessions as marina comes online Improve bike and pedestrian circulation Lake Erie **Edgewater Pier** Enhance existing pier • Maintain fishing Consider expansion **Parking and Traffic Flow** Consider parking management efforts in the main lot to encourage carpooling, biking, walking or transit Continue traffic management at roundabout Add preferred parking for carpool vehicles and EV charging stations Consider limiting areas accessible by dockless scooters **Edgewater Beach** Advocate with partners to supplement breakwall Increase dunes for sand control Edgewater Expand volleyball league play Add terraced seating along west shore Yacht Club • Add water-based play to provide feature for days with poor beach conditions ß Edgewater Marina Swimming Beach Beach Hous

RTA

RTA

Father Caruso Dr

Lakefront Reservation Cleveland Metroparks Lower Edgewater Park Master Plan December 2019

Volleyball

Battery

Park

 $\overline{\mathbb{A}}$

Scale in feet

2





 With partners, explore long-term potential to add shoreline buffer and habitat areas
 Enhance tree plantings and habitat areas, particularly for migration and pollinators
 Consider mechanism to curtail access when parking is at capacity

Lake Erie

Former Coast Guard Station

Pursue long term use agreement
Add water taxi stop
Pursue causeway repairs including new railings with partners
Continue to work with partners to expand youth programming
Consider tower access during summer weekends
Add buoys and enforce safe/slow zone

• Expand to Edgewater Beach

Whiskey Island Marina • Work towards increasing public access to water and consolidating boat storage

Whiskey Island Connector Trail • Completed by 2021 • Includes pathway lighting

NORTH

Scale in feet

Port of

Cleveland

Whiskey Island Marina Restroom and Shelter
 Onstruct new restroom and small shelter in this area

Marina, Restaurant and Parking Develop strategy for structures and parking



Lakefront Reservation

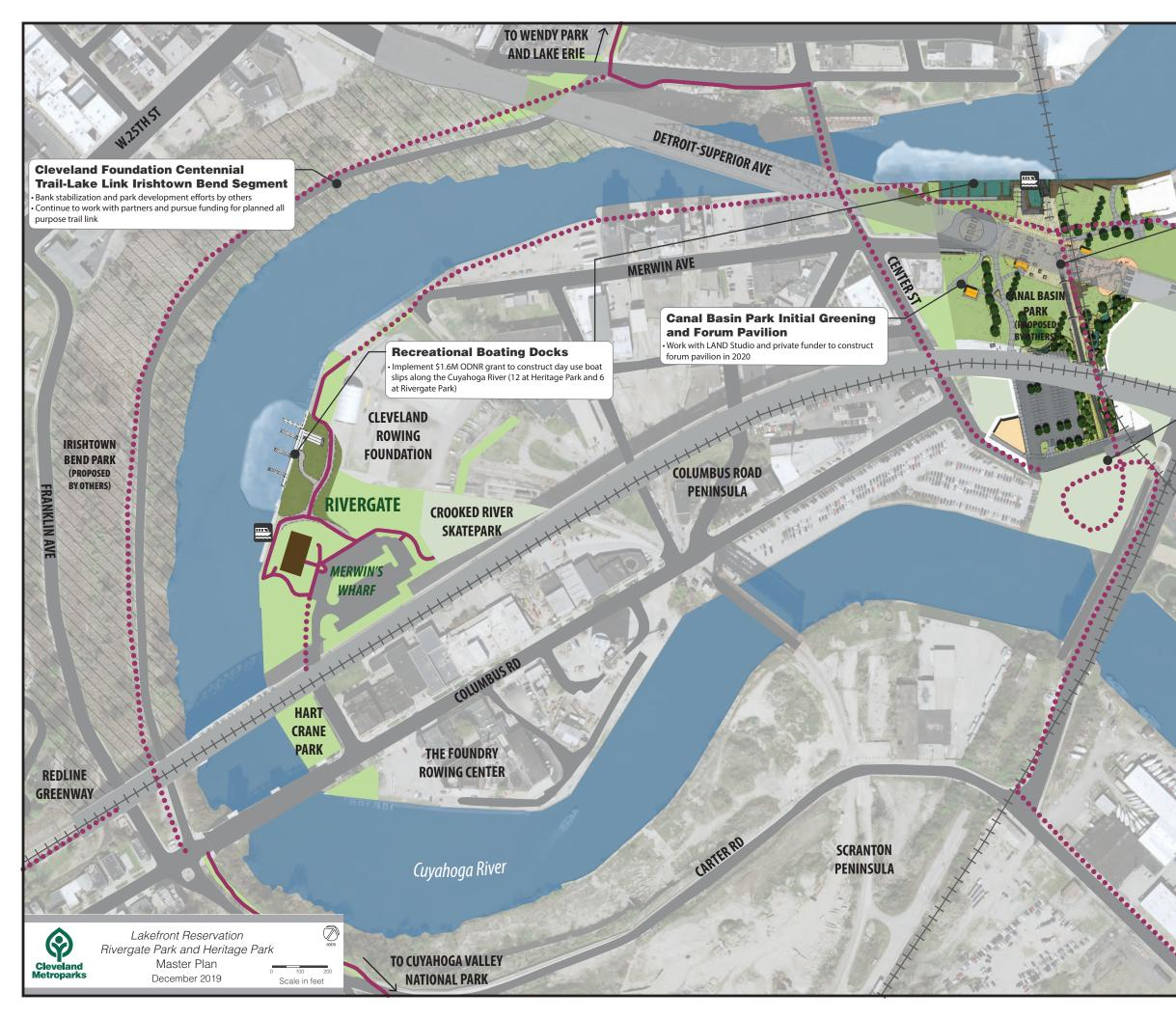
Wendy Park Master Plan

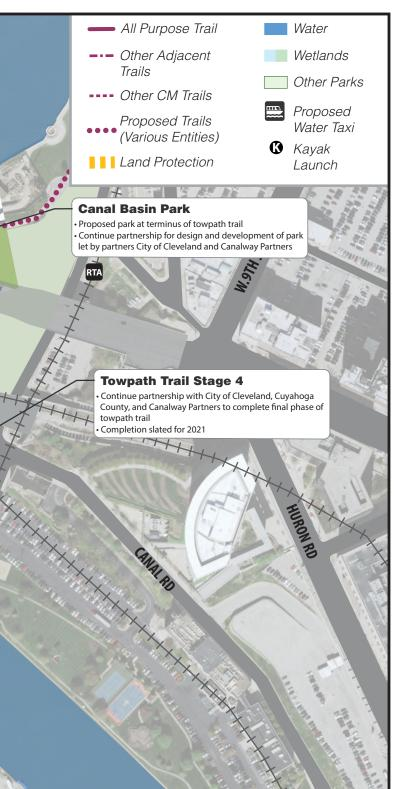
December 2019



Trail Connections

Trail links to Edgewater Park, Rivergate Park and surrounding neighborhoods to be complete by 2021
Manage trail access constraints on Willow Street lift bridge





TO SCRANTON FLATS, TREMONT, AND CUYAHOGA VALLEY NATIONAL PARK

Lakefront Opportunities and National Fish and Wildlife Foundation Planning Grant for Cleveland Harbor Eastern Embayment (CHEERS)

- Study lakefront from eastern edge of Burke Lakefront Airport to
 Cleveland Lakefront Nature Preserve
- Study long-term options for park expansion and improved circulation
- Work with partners to address bike, pedestrian and transit and improve equitable park access
- Study opportunities to provide wetland habitat and expand land area at E.72nd for increased water-based recreation and

1.2.0 B

education

 \oslash

Scale in feet

- Potential waterfront center site
 Expanded breakwall to allow sheltered bay for paddle sports
- and youth programs

Lake Erie

New Plaza

Create new gathering space overlooking water
Provide fire pit, seating and small water feature
Link to restaurant area with path/boardwalk

Shoreline Improvements

Pursue plantings along edge of water. Develop and plant submerged shelves to increase habitat Add kayak access

Western Dock

Activate with public programming in partnership with others

West Edge

Create shoreline wetland at inlet
Develop and manage prairie habitat

Cleveland Lakefront Bikeway

Improve wayfinding
Enhance safety at roadway crossings
Link to west and downtown along North and South Marginal Roads

Restaurant, Concession and Patio

Consider relocating concession
Improve building entry and reorganize parking
Enhance patio with plantings
Consider elevated structure to provide views over breakwater to lake

I-90

Along with community partners, explore recommendations for long-term safety, resilience, and alignment improvements

90



Lakefront Reservation E.55th Marina Master Plan - Draft December 2019



Improve Access

- Reduce drive pavement
- Add accessible path to waterfront platforms and connect to new plaza

Restroom

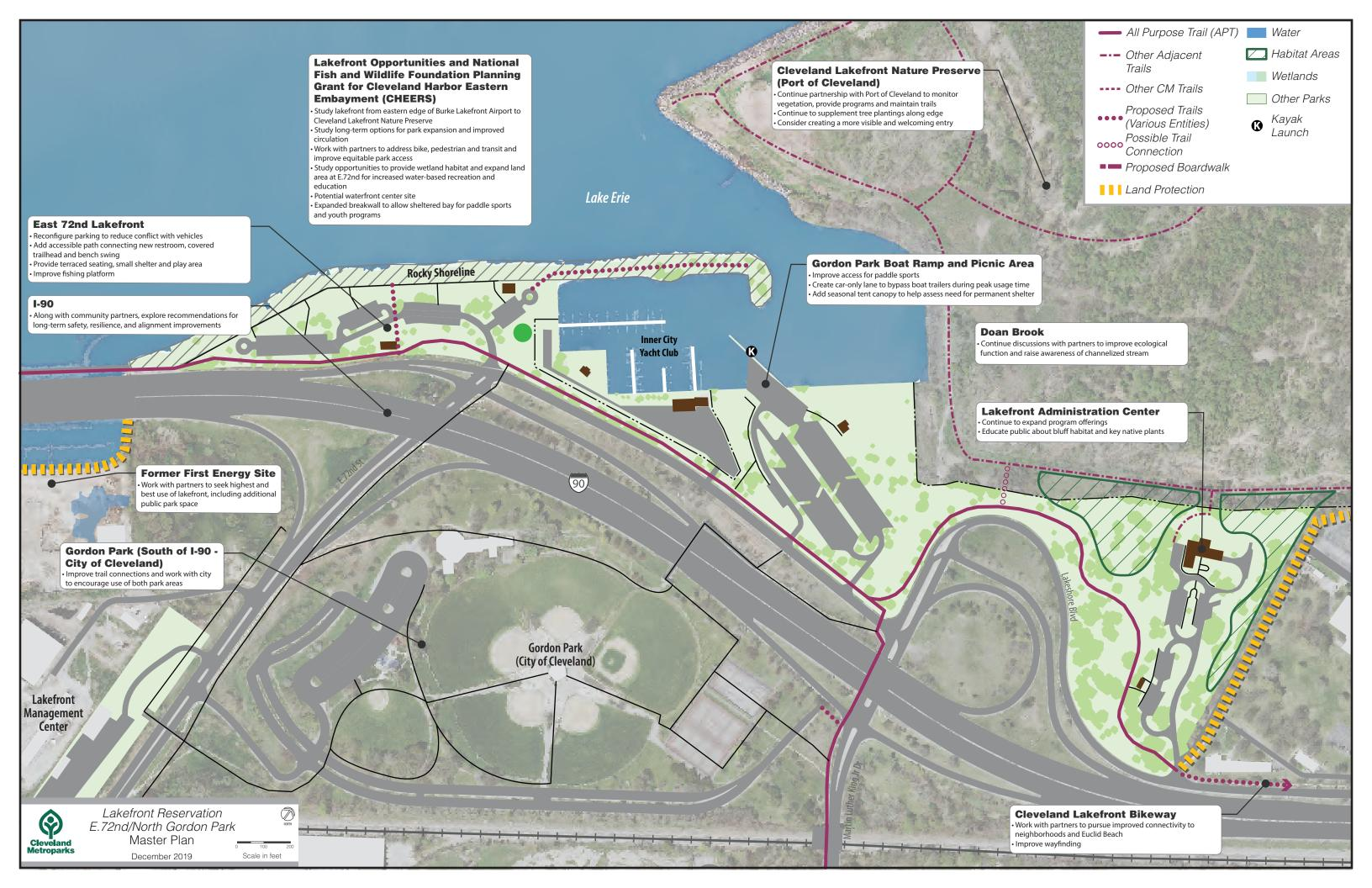
- Renovate; remove excess roof structure
- Consider rooftop viewing deck

Overlook with Bike Parking and Swing

Waterfront Improvements

- Study ADA access and fishing opportunities
- Add shoreline wetlands to increase habitat and mitigate shoreline wave action
- Add boardwalk feature as part of wetland development
 Work with partners to pursue outside funding for multiple
- improvements





Lake Erie

Cleveland Sign

Continue to manage photo op and promote on social media

Villa Angela

• Continue to monitor beach and swimming conditions. Expand sills as needed Improve natural surface trail Supplement woodland habitat • Work with Cleveland Public Library to develop trail link

Upper Lakefront Trail Add pedestrian lighting

Beachfront Walkway and Stormwater Improvements

 Connect pier to Villa Angela with ADA All Purpose Trail on beach level • Pursue green infrastructure in parking area and improve beach outflow

Enhance plantings on bluff

Shelter and Picnic Area

Improve site circulation; upgrade lighting and site furnishings

Euclid Beach Midway

 Continue to enhance core of Euclid Beach Park with plaza and overlook, placemaking features and site furnishings
Add lakefront pavilion for events and rentals. Consider glass, garage doors or wind screens

Develop play features with community partners, potentially including water play for days with poor conditions for swimming Consider removing perimeter fence

Euclid Beach Pier Area

Provide additional shoreline stabilization and plantings



Lakefront Connections



Euclid Creek Reservation Euclid Beach, Villa Angela and Wildwood Master Plan - Draft December 2019

Scale in feet

Pursue trail connections to East 156th and points west

K



Euclid Creek Connector, Cleveland Lakefront Bikeway and Lake Erie **Coastal Ohio Trail**

Continue to improve bicycle and pedestrian connections to and along the lakefront as a regional Cuyahoga Greenways priority

Link to main portion of Euclid Creek Reservation Monitor neighboring parcels and partnering opportunities

