

Process and Schedule

- Internal Kickoff January
- Concept 1 Review March
- Concept 2 Review May
- Chief's Meeting July 19th
- Board Meeting August 18th
- Visits with External Stakeholders
- Public Open Houses September
 - 6:00 -7:30 PM each night
 - Tues. 13th Brecksville / Sleepy Hollow
 - Weds. 14th Hinckley / Red Wing
 - Tues. 20th West Creek / Confluence Room
 - Weds. 21st Bedford / Shawnee Hills
- Evaluate Input /Final Concept- Oct.
- Draft Final Plans / Board Nov./Dec.
- Final Plan Production Dec./Jan.













Reservation Plan Framework

Vision

Overarching Big Idea



Guiding Principles

Long Term Concepts

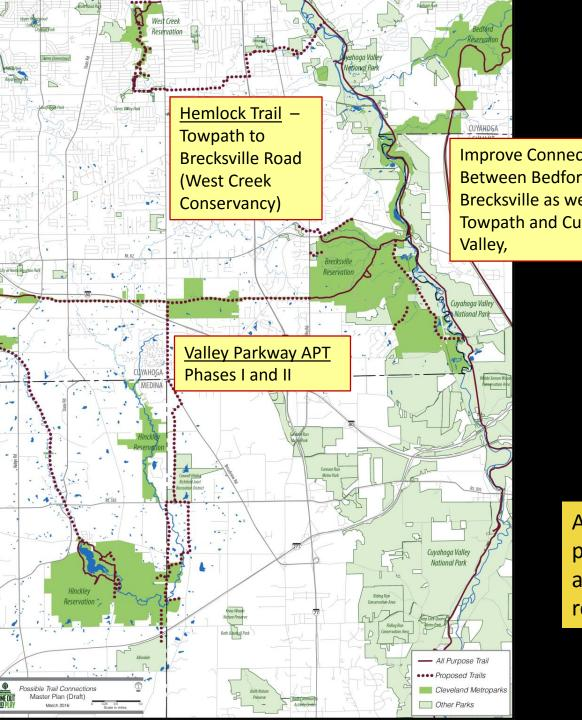
Tied to Strategic Goals



Actions

Specific Park Features, Programming, and Management Activities

Track with Strategic Goals

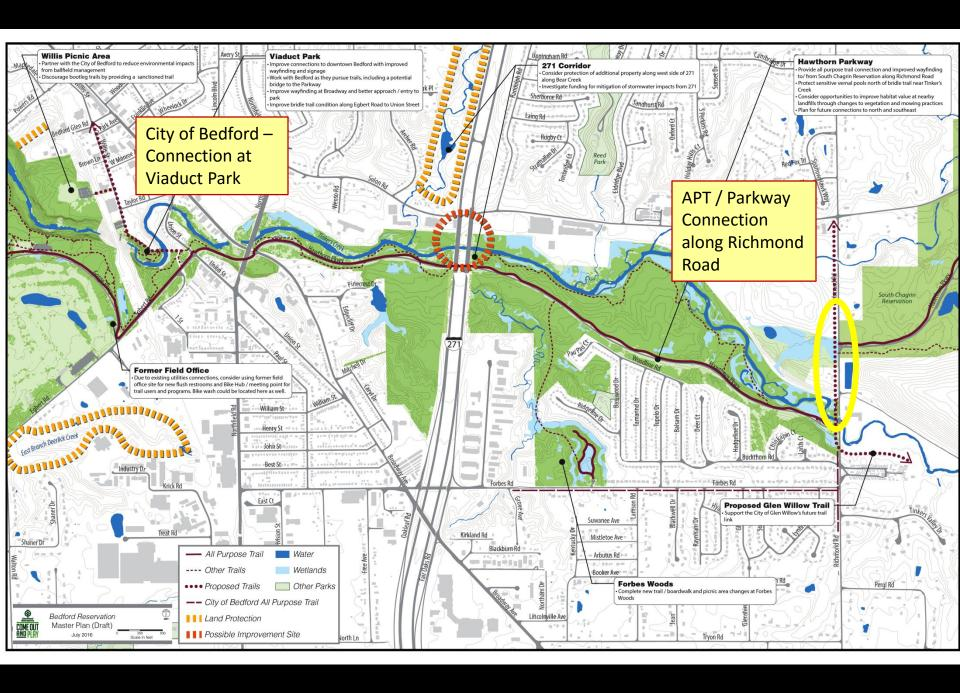


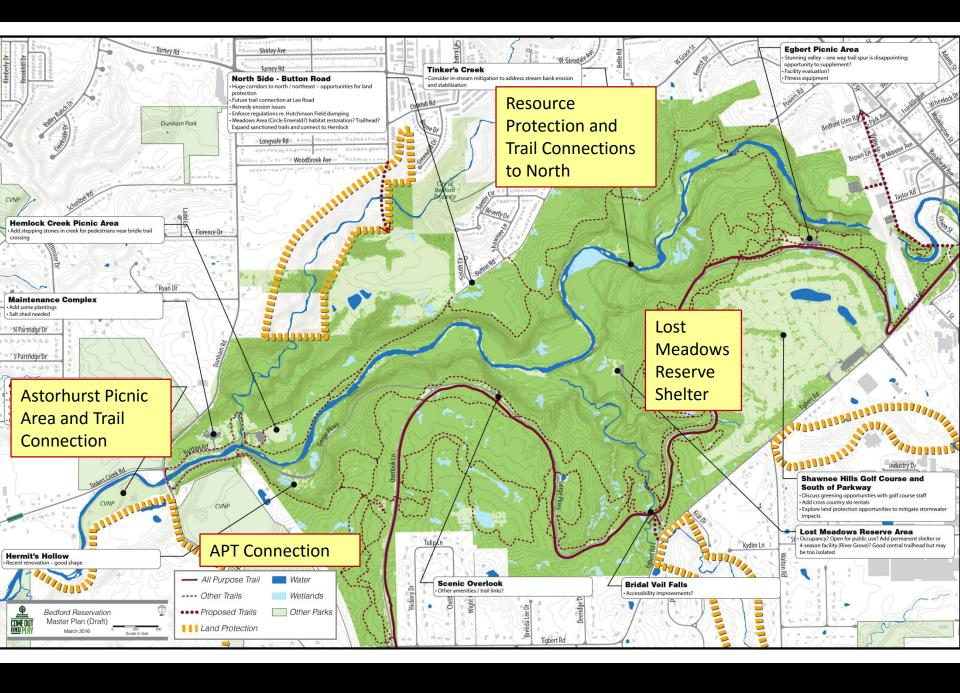
Improve Connections Between Bedford and South Chagrin along **Richmond Road**

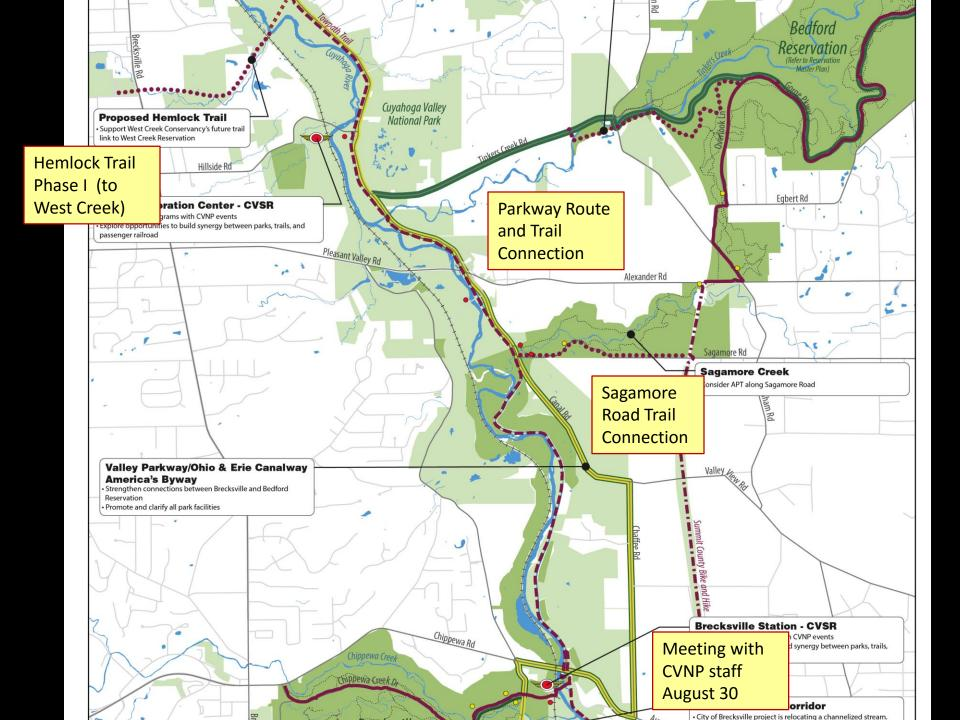
Improve Connections Between Bedford and Brecksville as well as **Towpath and Cuyahoga**

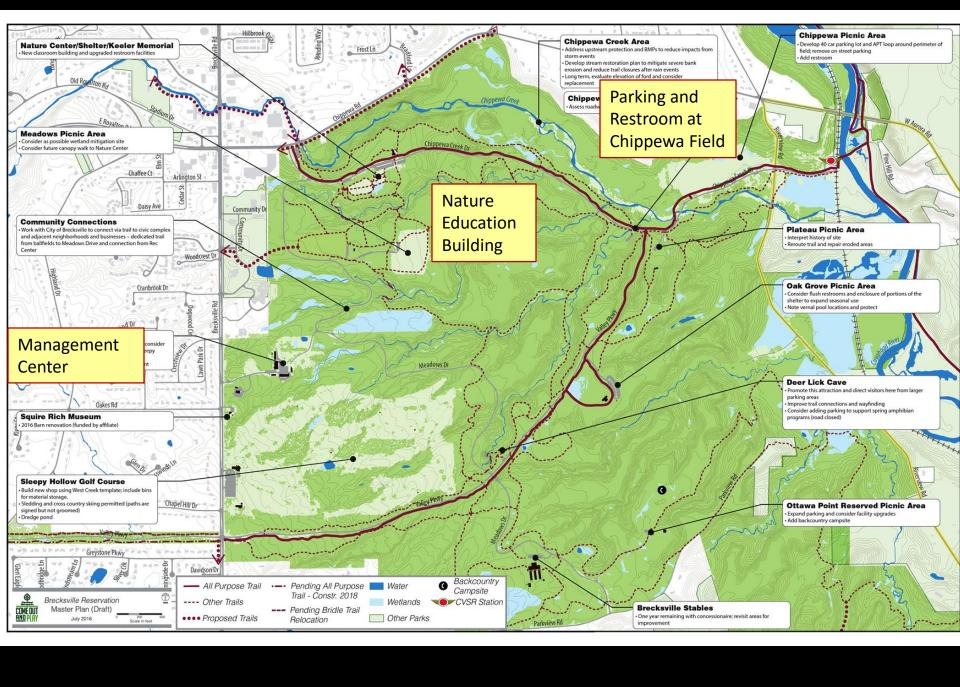
CONNECTIONS

Advance trails that connect parks to neighborhoods and to local, state, and regional networks

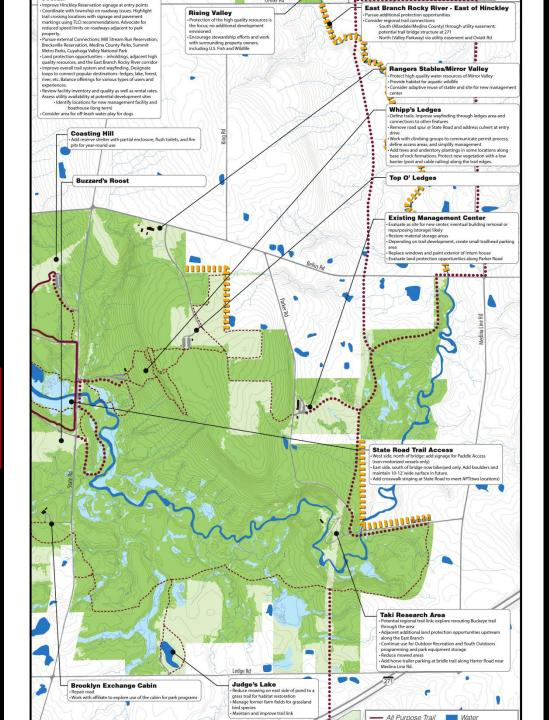










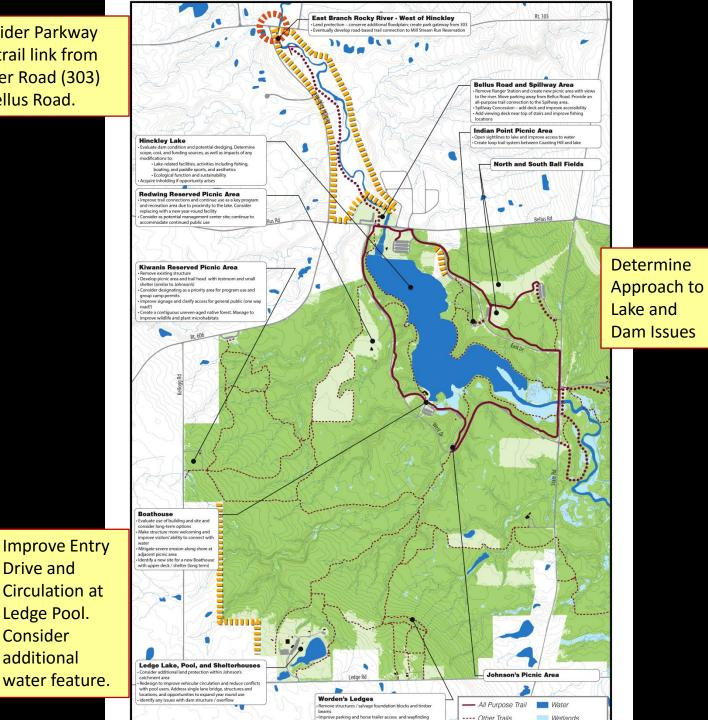


Select Preferred Site for New Management Center Continue East
Branch Rocky River
Protection Efforts

Consider Parkway and trail link from Center Road (303) to Bellus Road.

Drive and

Ledge Pool. Consider additional



Watershed Stewardship Center West Ridgewood – roadway width cannot accommodate cyclists Work with partners for conn link to adjacent properties **Monarch Picnic Area NE Trail and West Ridgewood Wetland** and Greathouse Wetland Potential overlook to downtown (Coordinate with St. Sergius, Note WRYC line of sight easement to Fenn Tower at CSU.

Address sidewalk along Broadview; consider replacing with APT **Bluebird Point** Add natural surface loop if adjacent land be accessible (Parmadale) Continue monitoring landfill cap and vegetation plus antenna structures Add neighborhood connections and wayfinding
- Work with Parma to improve pedestrian access and
add crosswalisk) on Broadview
- Pursue stream restoration opportunities and
mitigate severe erosion at bridges
- Designate route(s) and utilize boardwalks to avoid Continue to work with West Creek Parmadale Property use of the property in accordance with Park District mission and goals and West Creek Reservation Vision and Guiding Principles Conservancy to expand protection and increase Center Park and SW Trail Spur connections City of Parma has issues along Parkview Drive / Hilltop Dr **Dentzler Road Trailhead** Evaluate long term potential to regrade trail and improve to all-purpose trail to provide accessible route or determine alternative all-purpose trail route and links Overall
Grant-Dr

Continue to partner to expand land protection and Incorporate drainage improvements
 Make trail connections to the south through new acquisition Continue to partner to expand and protection and regional connections see West Creek Conservancy Pand On The Continue to the Conservancy Ones and Improve sustainability of trail system. Pursue registrobrodic connections and remove unsanctioned trails of Vallage Population of Connections and Province of Continue to Co E St. vs. vs. St. St. of St. St. and drainage issues Sheridan Dr ebannahahanbanba -Nottingham-Dr — All Purpose Trail ---- Other Trails West Creek Reservation •••• Proposed Trails Other Parks Master Plan (Draft) **Coventry Road Connection** III Land Protection

Keystone Picnic Area

