Embrace the Lake: CHEERS for Access, Equity and a Resilient Future in Cleveland

Summer Community Update, August 10, 2023



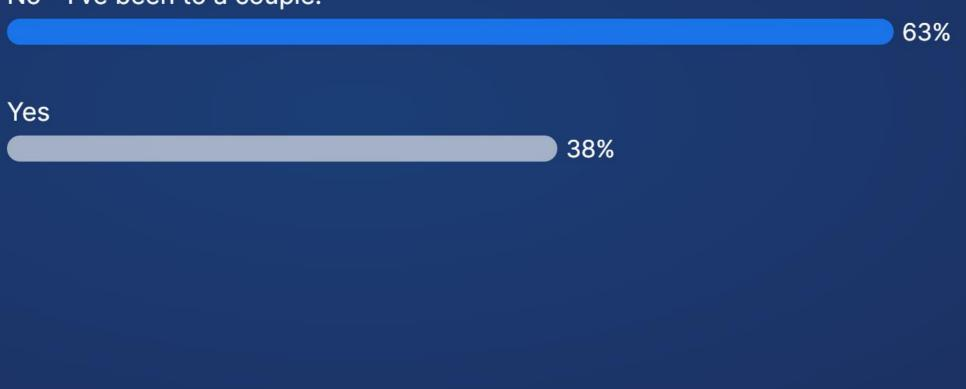




Join at slido.com #3500 363

Is this your first engagement event for CHEERS?

No - I've been to a couple!





We want to hear from you!

The Launch & The Shore

see and do at the lake

front in the summer?

Slido.com with the code #3500363



Cleveland Lakefront Nature Preserve



Join at slido.com #3500 363

☆ C >

What do you like to see and do at the lake front in the summer?

Boogie bording

See wildlife
Swim
Playing with my kid

Kayaking
just hang out! And paddle
Picnic

Kayaking
watch
bird
Go to the beach

hike
watch
bird
Go to the beach

swim, boat, take my dogs
swim, relax
Sunsets
Go to beach

Ride bike, swim, relax
Sunsets
Go to beach

the Partners CHEERS - Cleveland Harbor Eastern Embayment Resilience Study



Project Partner Lead Contacts:



Kelly Coffman

Principal Planner 4101 Fulton Parkway Cleveland, OH 44144 (216) 635-3299 (Office) Email: kbc@clevelandmetroparks.com



Linda D. Sternheimer

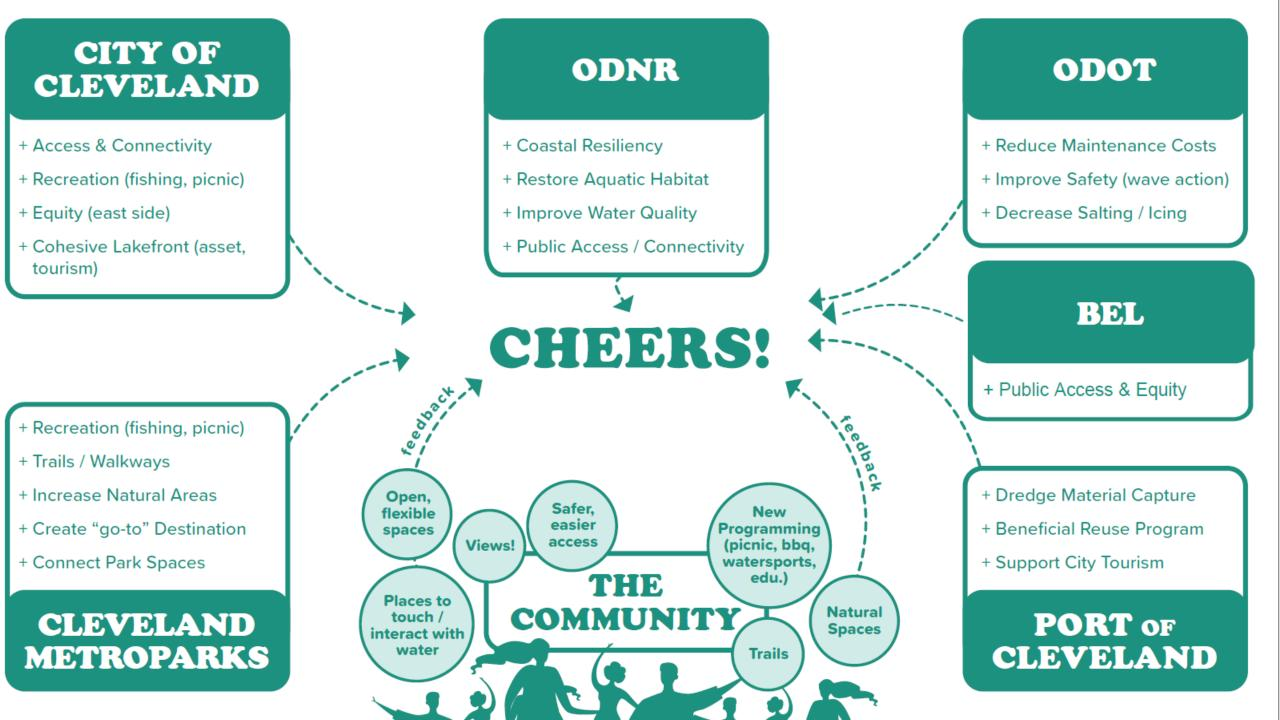
Director, Urban Planning and Engagement 1100 West 9th Street - Suite 300 Cleveland, OH 44113 Phone: 216-377-1348 Email: <u>Linda.Sternheimer@portofcleveland.com</u> Ariel International Bike Cleveland Bluestone Heights Campus District

CEI

City of Cleveland – Wards 7 and 9 **Cleveland Cultural Gardens Cleveland Museum of Natural History Cleveland Neighborhood Progress** Cleveland State University – MUPD Greater Collinwood CDC Cuyahoga Soil and Water Conservation District Cuyahoga County - Dept of Planning, Public Works, and Public Safety Cuyahoga County Council Cuyahoga Land Bank Cuyahoga River AOC **Doan Brook Watershed Partners Destination Cleveland**

Dominion Energy **Downtown Cleveland Alliance** East Clark Elementary Bird Nerds Famicos Forest City Yacht Club Friends of Kirtland Park Glenville **Greater Cleveland Partnership Greater Cleveland Regional Transit** Authority (GCRTA) Green Ribbon Coalition Holden Parks Trust Ingenuity InterCity Yacht Club **Kirtland Bird Club Kirtlandia Society** Lake Erie Coastal Ohio Trail Scenic Byway Lakeside Yacht Club LAND Studio

MidTown CDC **ODNR** Division of Wildlife NEORSD NOACA Phastar St. Clair Superior Development Corporation **Slovenian National Home** St. Martin de Porres High School The Foundry Trust for Public Land UCI Upcycle Parts Shop USACE Village of Bratenahl West Creek Conservancy Western Cuyahoga Audubon Society Western Reserve Land Conservancy



ARUP

Project Management, Civil, Electrical, Lighting, Sustainability, Transportation, Resiliency, Bridge, Cost Estimating, & Financing Strategy

Project Management, Landscape Architecture, Community Engagement



Resource Group Ecology and Habitat Designs



Environmental, Cultural, & **Historical Consulting**


KS ASSOCIATES

Coastal Engineering, Surveying and Submerged Lands Lease



Geotechnical Engineering

The strategy is focused on developing an **equitable** and **resilient** future for Cleveland's east side lakefront and centers existing residents



Thanks for your continued engagement!



Join us at a **Community Open House** 2 Dates + Times, Pick One! **1 THURSDAY, FEB 2**

Goldhorn Brewery 1361 E 55th St, Cleveland, OH 44103 5:30 - 7:30 pm

SATURDAY, FEB 4 EJ Kovacic Rec Center 6250 Saint Clair Ave, Cleveland, OH 44103 1:30 - 3:30 pm







What have we been up to this

spring?

- + February Community **Engagement Results**
- + Site Enabling Studies and Findings
- + Masterplan Refinement Process and Revised Plan









Offshore H_ = 18.4', T_ = 9.6 sec., S set Wind =

Mahore H_ = 15.4, T_ = 0.6 sec., Sunt. Wind-


32000 OH-N NAD83 Easting (U.S. Su

2160000 2180000

2180000 22000

OH-N NAD83 Easting (U.S. Sun

2160000



Key Takeaways

1% Annual Chance (100-Year) Tmo2 (sec.), Offshor What is CHEERS

> Programming related to the new amenities. Particularly education around new habitats, nature, and protecting the environment

Relationship building over "engagement," especially with residents from the adjacent neighborhoods

Highlight access to parks as a driver of health - this is an opportunity to build in a healthy systems / living framework

TOP 3 PROJECTS



Safe and accessible connections were the top priority and questions

Where will parking be Improved safety for pedestrians & bicvclists on 55th & 72nd Streets Connect to other community assets





"Optioneering"

Strategies to Refine the Masterplan

SHIFT West

NARROW Isle





EXPAND Landside

Option 1 5,600 LF		Option 2		Optio		
		7,20	0 LF	6,400 LF		X
Land side:	34.5 acres	Land side:	37.5 acres	Land side:	50.7 acres	L
Isle:	35.8 acres	lsle:	32.5 acres	Isle:	14.5 acres	
Cove	33.5 acres	Cove	30.0 acres	Cove	35.5 acres	s

February Community Engagement Results

Engaged over 200 people through inperson events and virtual survey!

Programming related to the new amenities. *Particularly education around new habitats, nature, and protecting the environment*

Relationship building with adjacent neighborhoods. Over "engagement"

Highlight access to parks as a driver of health. *opportunity to build in a healthy systems / living framework*

Safe and accessible connections

Top priority and questions: Where will parking be? Improved safety for pedestrians & bicyclists on 55th & 72nd Streets? Connect to other community assets?

TOP 3 PROJECTS





THE COVE

THE SHORE

GREENWAYS



We talked about equity and park experience

Accessibility, provide equal and <u>intentional</u> access to the park and lakefront for the local community

Highlight <u>generational narratives</u>, provide space to hear about the different lived experiences and evolution of the lakefront from the community

More <u>educational</u> opportunities, group events, and programming - especially for kids

"MLK and gardens didn't used to exist for us (African Americans). It was forbidden, but I would ride my bike down there to see the lake. Now I am the president of the African American garden."

"I remember before I-90 my brothers and I would run across the road and go to the lake almost every day!"

"I'm excited to take my kids, who will one day take their kids to the park."

How to keep the shoreline alive

Creating a 365-park and lakefront experience

Community-generated art and opportunities to incorporate historical markers

Better connections and access to the neighborhood and nature preserve

Safer pedestrian / biking experience and more park & walk/bike options

Educational programming and activities to create more awareness and understanding of why it's important

TOP 3 PROGRAMS







SEASONAL EVENTS EDUCATIONAL PROGRAMS WITH SCHOOLS WAYFINDING & SIGNAGE

TOP 3 ACCESS + CONNECTIONS PROJECTS







CONNECTION TO NATURE PRESERVE LIGHTING AT HIGHWAY CROSSINGS MURALS AT HIGHWAY CROSSINGS

TOP 3 NATURE/HABITAT PROJECTS







EDUCATION AROUND HABITAT TYPES

IN-WATER NATIVE MUSSEL CAGES

FISHING PIERS

You and the Lake!

Currently Do At The Lake

- Most of the activity is around the E 55th St Marina for fishing, North Gordon Park, and the Nature Preserve.
- Top activities include: Fishing, Bike/Scooter, Walking

Want To Do At The Lake

- What people want to see most at the lake is as much fishing as possible, better access from the neighborhoods, new or improvements to pedestrian bridges, and well lit trails and plenty of amenities within the park.
- Some of the proposed amenities or activities include: food truck pavilion, places for concerts / live music, renovate & reuse of old aquarium, land bridges, and viewsheds for a "photo-op" of the view

Excited To Do At The Lake

- People are most excited to have access and to have the opportunity to spend more time at the lakefront.
- Top projects or experiences people are looking forward to are: biking & walking trails, nature programs, kayaking (kayak rentals), having consistent public access.



Master Plan Refinement

Connect with Nature

Excitement over the many new plant and animal species

Maintain existing fishing areas during construction until new fishing access is built

Potential programming

ideas: community tree care program to adopt/plant a tree

Touch the Water

ENHANCEMENTS TO ACCESS



PEDESTRIAN EXPERIENCE ACROSS I-90

IENCE NEW PEDESTRIAN BRIDGE

Most use E 72nd St, agree there needs to be improvements to lighting and perception of safety

Consistent and connected bikeways

(from the neighborhood and connecting to the west side)

Improvements to **Gordon Park pedestrian bridge** (visual interest and better ground connection)

Play at the Shore

TOP 3 WAYS TO USE THE LAKEFRONT





BOATING + KAYAKING

PICNIC / FLEX SPACE WALKS / BOARDWALK SPACE

Better bike infrastructure and

access to the lakefront with bike network in the park

Strong interest in **water activities** – boating, kayaking, and fishing and places to rent equipment

Re-purpose the old aquarium for community use

Upcoming Engagement

<u>Goal:</u> Present Refined Masterplan and design process and continue to hone the design and programming

<u>Style:</u> *Smaller work-sessions* (breakout groups, pop-up events, etc.)

• Discuss topics, design/sketch together with the community, stakeholders, partners and the design team

Focus: We want to have *Community Conversations*

 Topics specific to the project moving forward (equity, programming, habitat, environmental justice, education, access, etc...)



What topics do you want to discuss at the community conversations?





Join at slido.com #3500 363 ⊛ □ →

What topics do you want to discuss at the community conversations?



Site Investigations & Enabling Studies

Cultural and Environmental assessments were conducted



✓ Section 106 Scoping Request

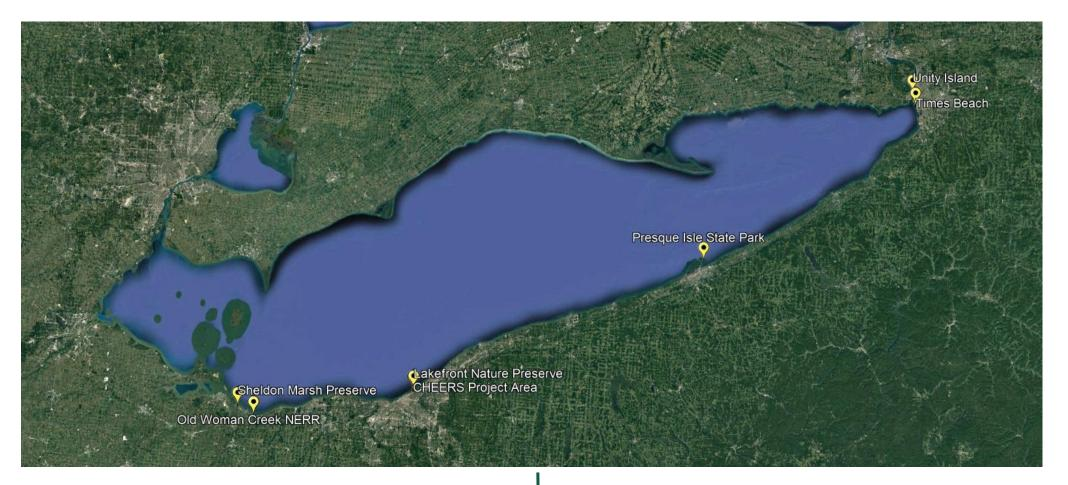
 The proposed development outlined in the masterplan will have no effect on historic properties. Substantial changes to the project design should be coordinated with SHPO.



✓ Level 1 Ecological Survey Report

- Status completed on March 31
- $\,\circ\,$ Phase II ESA is recommended prior to construction
- Excavation within 300-ft of the boundaries of the Gordon Park Landfill will require a Chapter 513 Permit from the Ohio EPA.

Local and regional ecological reference site visits complete



"Naturalized" Dredge Disposal Areas

Natural Areas / Preserves

Focus on habitat zone analysis from reference site visits



Naturally Occurring Habitat Zones

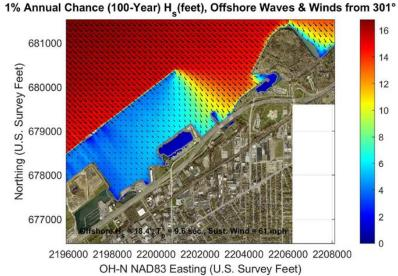
Deepwater (>4' water depth) Shallow Near Shore (<4' water depth) Wetlands Meadow Upland Woodland

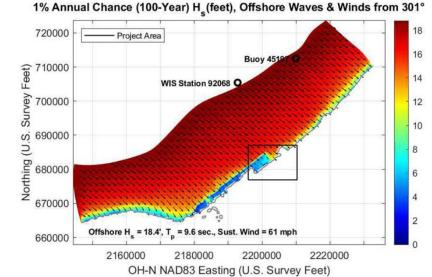
Human Dependent Habitat Zones

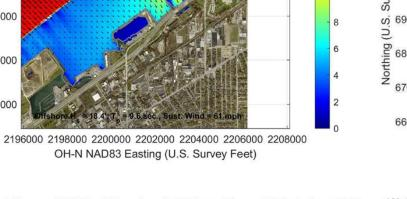
Barrier Beach

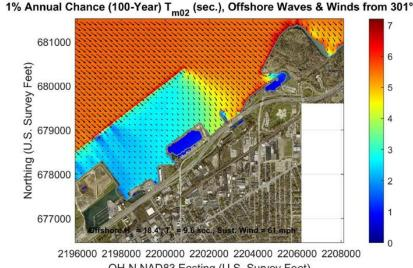
Revetments and Bioengineered Walls/Breakwaters Green Infrastructure/Stormwater Management


Advancement of wave modeling

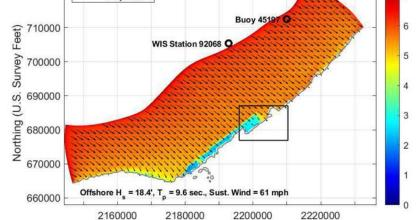






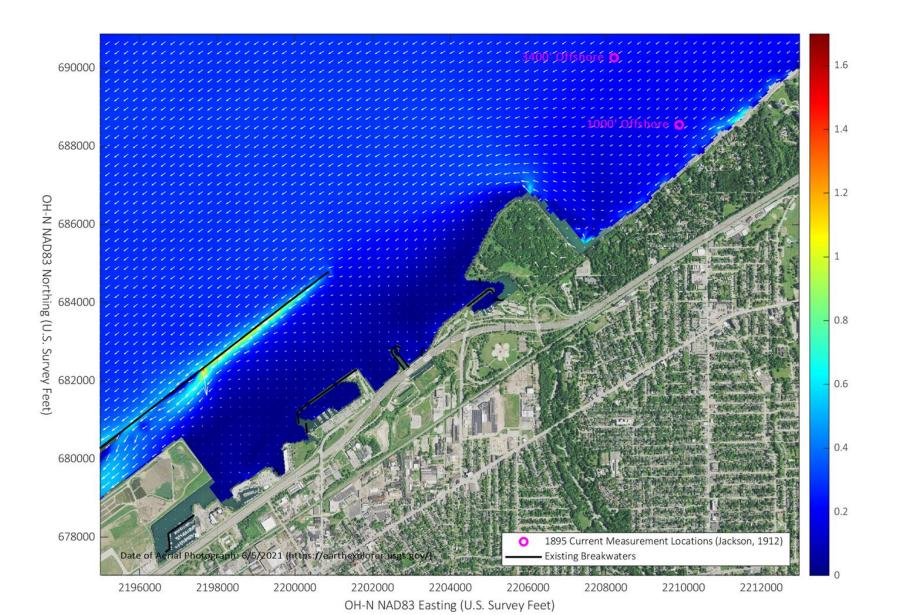






time (ILC C OL DOO E. Last

Creation of 3D flow model



Lots of permitting coordination!

- U.S. Army Corps of Engineers
 - Section 404 Permit
 - Section 10 Permit
 - Section 408 Review
- Ohio Department of Natural Resources
 - Shore Structure Permit
 - Submerged Lands Leases
 - Consistency Certification
- Ohio Environmental Protection Agency
 - 401 Water Quality Certification

- U.S. Coastal Guard
 - Private Aids to Navigations
- Agency Coordination
 - Ohio History Connection
 - ODNR Division of Wildlife
 - U.S. Fish and Wildlife Service
 - City of Cleveland
 - Cleveland-Cuyahoga County Port Authority

Masterplan Refinement



Design Refinement Goals

Creating a plan that maintains and expands on the CHEERS resiliency vision



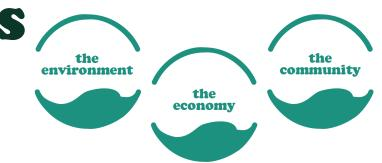
<u>Reduce the cost</u> by reducing the overall length of breakwater, while maintaining dredge fill capacity (20years)



Expand ecology by creating diverse, site-appropriate terrestrial and aquatic habitats



Reduce the risk of adverse affects to water **<u>quality</u>**, provide movement of water through the cove to address water quality concerns





Address trash reduction, and consider overall park operations



Expand upon the priorities identified in the Masterplan for programmatic opportunities, and continue to develop and refine the park programs based on community outreach events



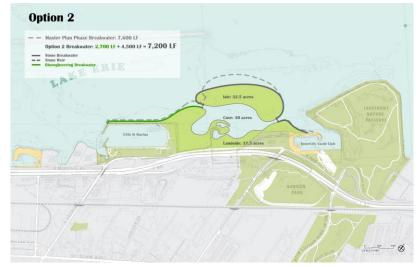
Improve park access, links to the neighborhood and community, and expanded parking for new park amenities



SHIFT West



NARROW Isle



EXPAND Landside



XL

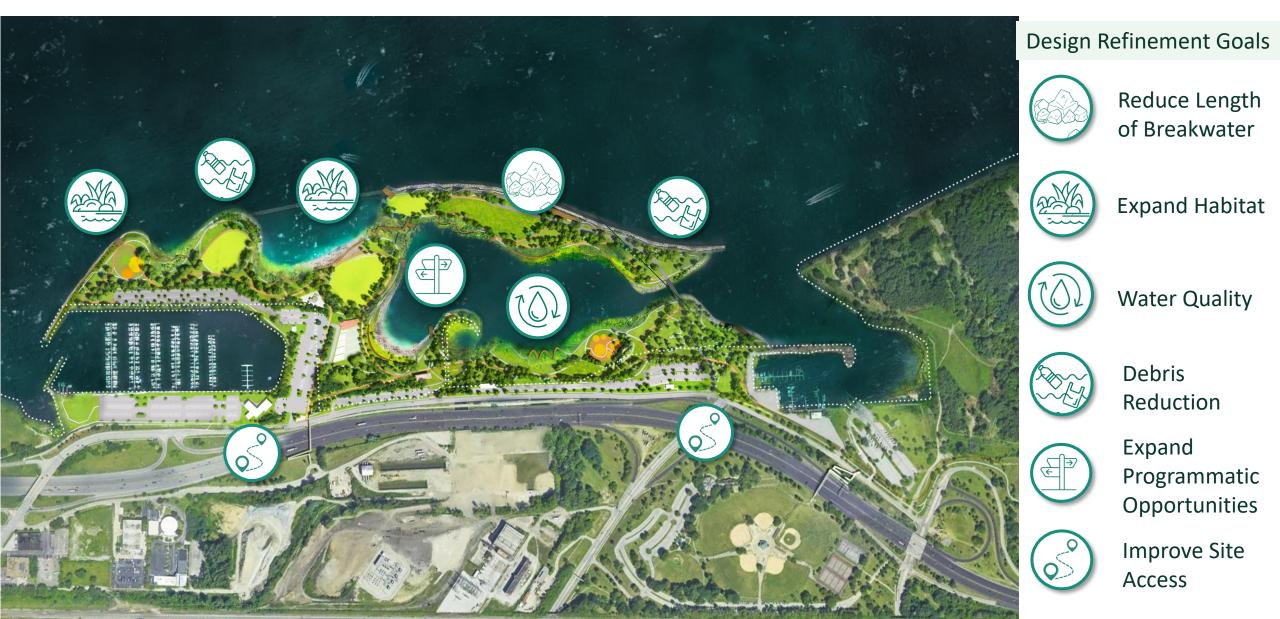
L

Μ

S

	Master plan Phase 7,600 LF		Option 1 5,600 LF		Option 2 7,200 LF		Option 3 6,400 LF	
BREAKWATER PERIMETER								
LANDMASS	Land side: Isle: Cove	35.7 acres 35.2 acres 40.8 acres	Land side: Isle: Cove	34.5 acres 35.8 acres 33.5 acres	Land side: Isle: Cove	37.5 acres 32.5 acres 30.0 acres	Land side: Isle: Cove	50.7 acres 14.5 acres 35.5 acres

The Refined Plan



The Refined Plan



Partner Updates

City of Cleveland Parks and Recreation Master Plan

The City of Cleveland's Mayor's Office of Capital Projects is in the first phase of planning the future of parks and recreation in the city of Cleveland.

The city is working with a consultant team and conducting a collaborative and public-centered planning process.

More information and a survey are at www.cleparksrecplan.com



City of Cleveland North Coast Harbor



Cleveland wants feedback on downtown lakefront draft plan that includes beach, 'land bridge' with a graceful curve & more

Updated: Jul. 27, 2023, 5:07 p.m. | Published: Jul. 27, 2023, 3:10 p.m.

By Steven Litt, cleveland.com

1/1

Cleveland unveils new vision for downtown lakefront land bridge

James Corner Field Operations

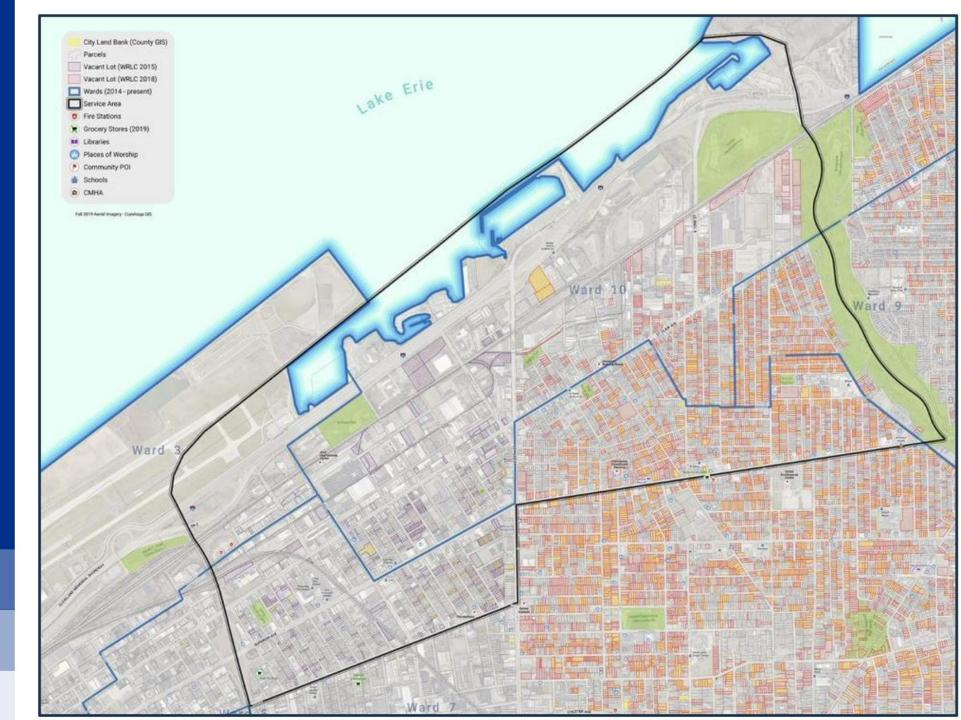
See <u>www.clevelandnorthcoast.com</u> for more information and a survey

Renderings depict images of a Cleveland lakefront land bridge designed by James Corner Field Operations to connect downtown to waterfront attractions including the Rock and Roll Hall of Fame, Browns Stadium, and the Great Lakes Science Center.



Wayfinding Planning Process Starting Fall of 2023

ST. CLAIR Superior Service Area:





SCSDC STRATEGIC GOAL AREAS



People

•Engaging Residents •Promoting a Safe Community •Connecting Businesses



Strengthening the Housing Stock
Leveraging Assets & Activity Nodes
Enhancing the Neighborhood
Advocating for Access



•Sharing Our Story

- Building Organizational Capacity
- Stabilizing Finances
- Maintaining Stable Governance

Importance of Wayfinding :

Wayfinding...



- Shows that a place is well loved and cared for, which attracts businesses and investments
- Increases a sense of neighborhood pride
- Improves connections to Lake Erie
- Provides support for local businesses through marketing

This grant will cover the costs for wayfinding signs, neighborhood banners, and a neighborhood welcome sign

Wayfinding in Cleveland:



Project Timeline:

Expected Start Date: July 1st, 2023 Expected End Date: June 1st, 2024



- Planning (6 months)
 - Guide Studio will develop a plan for the design, placement, and implementation of signage
- Implementation (6-12 months)
 - Signs and banners will be produced based on designs by Guide Studio and installed around St. Clair Superior

Cuyahoga County ARPA: \$50,000

- Project Implementation - Received

Cleveland Foundation: \$25,000

- Wayfinding Plan - Received

Ohio and Erie Canalway: \$25,000

- Wayfinding Plan - Pending

\$350,000 Gap – Fundraising Strategy

stclairsuperior.org



Project Support Opportunities

