



#### **OUR MISSION**

Protecting nature, connecting communities and inspiring conservation of our world.



#### **CORE GOALS**

#### **CONSERVE**

land, wildlife and water to protect the beauty, ecological function and resilience of our region and the world.

#### **CONNECT**

people to nature and each other to build community and inspire positive action.



all people to explore the parks and zoo and prioritize inclusion, diversity, equity and accessibility.





and serve people with high quality facilities, compelling zoological experiences, volunteer and recreational opportunities and captivating programs and events.



#### SUSTAIN

and uplift our region, our parks, our people and our infrastructure for future generations.

#### **INNOVATE**

by exploring new solutions to expand the health and well-being of our region and the world.







- Euclid Creek
- North Chagrin
- Acacia
- New Acquisitions







- South Chagrin
- Bedford
- Brecksville
- Hinckley



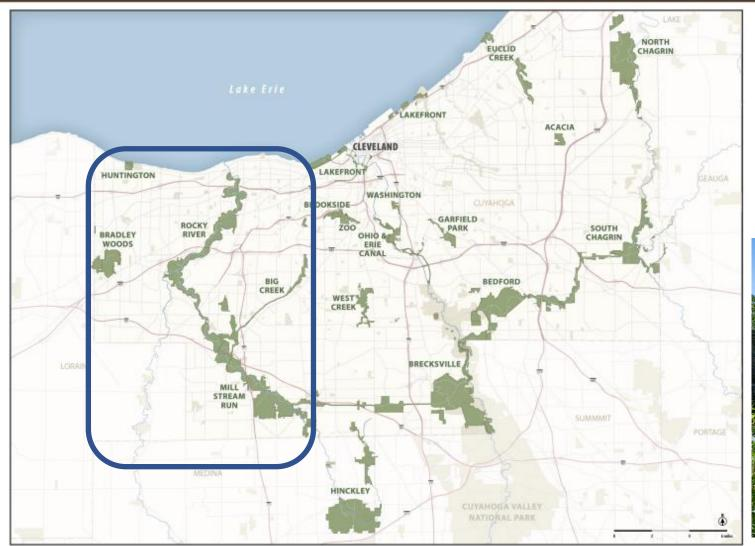




- Garfield
- Ohio and Erie Canal
- Washington
- West Creek
- Big Creek
- Brookside







- Mill Stream
- Rocky River
- Bradley Woods
- Huntington







- Lakefront
- Rivergate



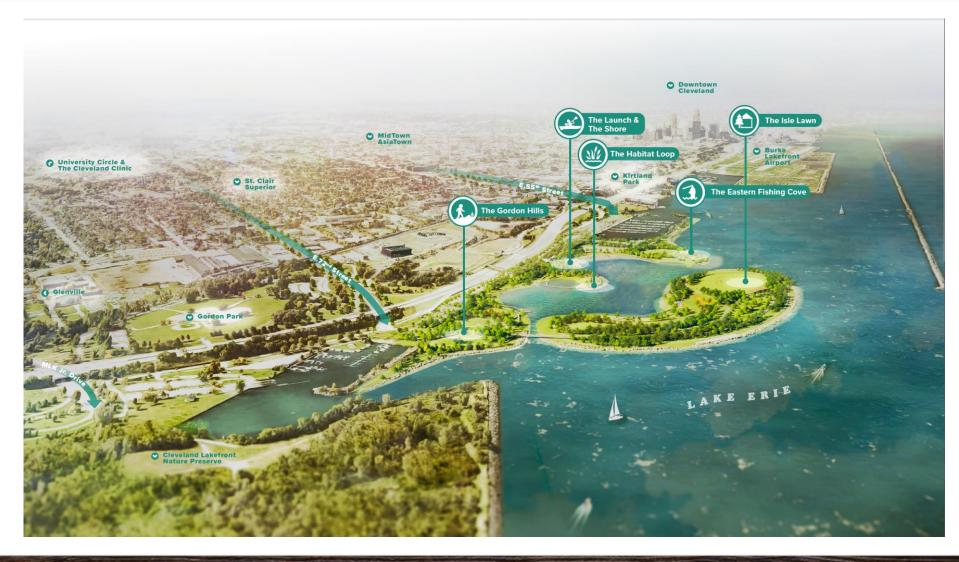


### **CHEERS** Cleveland Harbor Eastern Embayment Resilience Strategy

#### **PROJECT PARTNERS:**

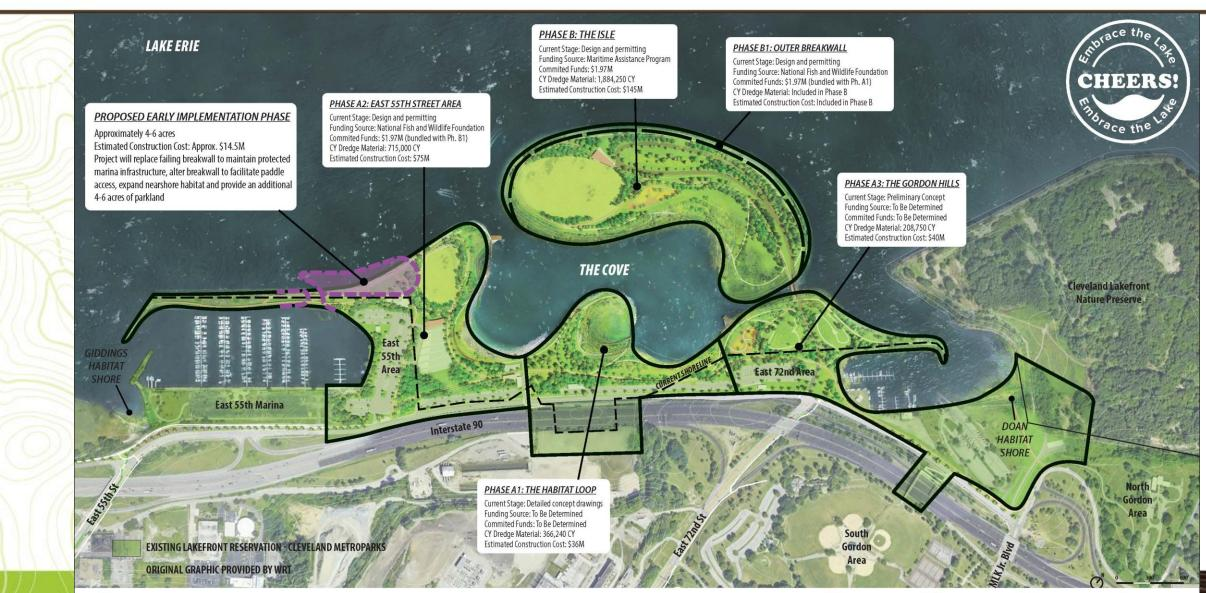
- Black Environmental Leaders Association
- City of Cleveland
- Cleveland Metroparks
- Ohio Department of Natural Resources
- Ohio Department of Transportation
- Port of Cleveland

Nearly \$6 M in grants and local match commitments are currently in hand for project design and permitting.





# **CHEERS** Preliminary Phasing Plan














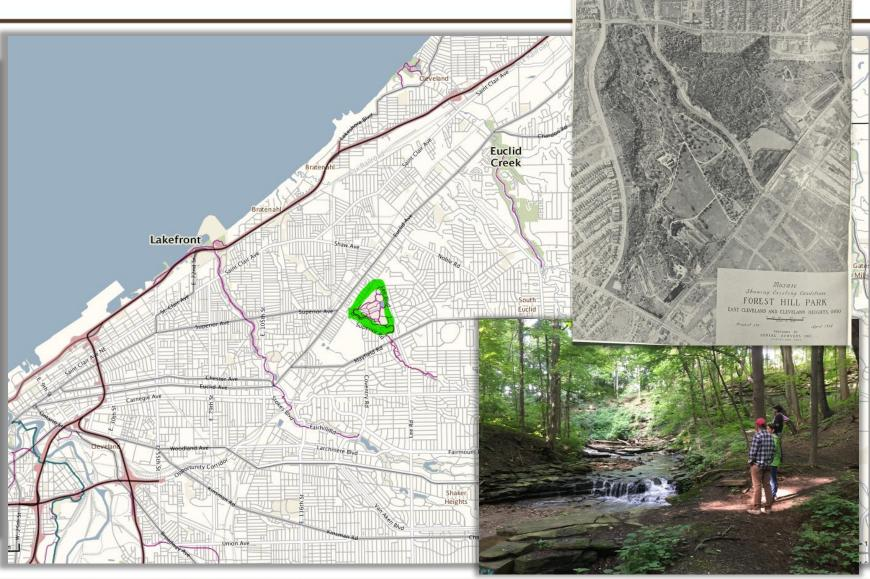






## **Forest Hill Park**





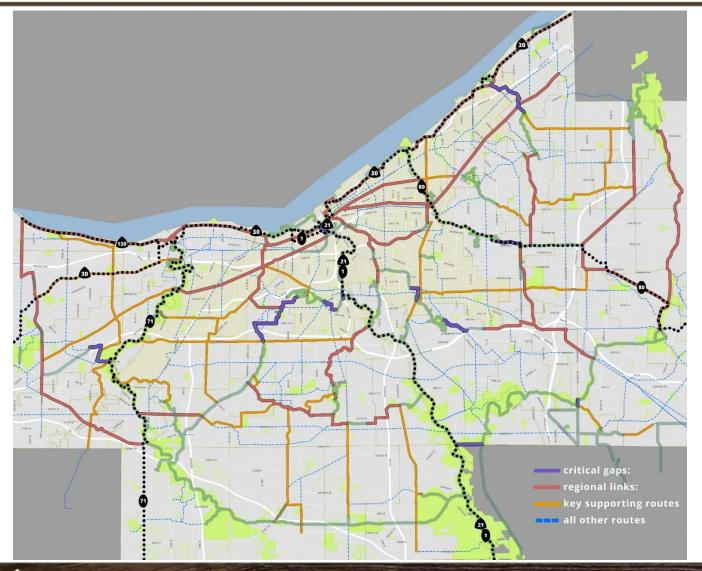


### **Euclid Beach Park**





## Cuyahoga Greenways Plan – Cuyahoga Greenways Partners

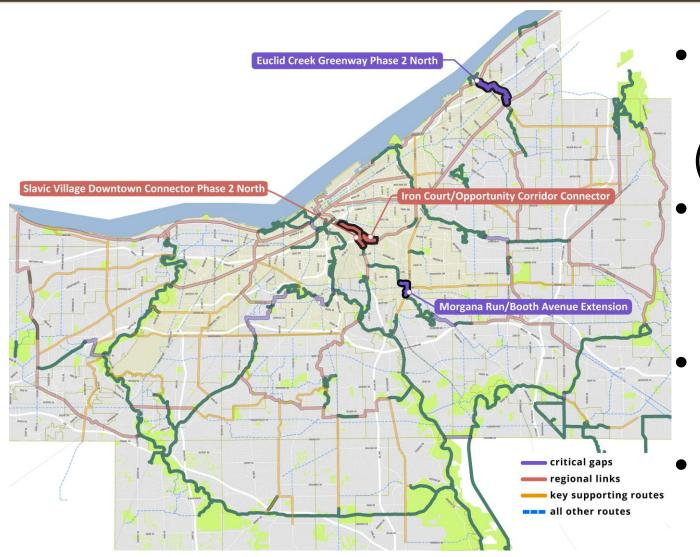


- Critical Gaps
  - > 12 Projects (14 mi.)
- Regional Links
  - > 27 Projects (132 mi.)
- Key Routes
  - > 30 Projects (111 mi.)
- Supporting Routes
  - > > 350 mi.





### **RAISE** — Rebuilding American Infrastructure with Sustainability and Equity



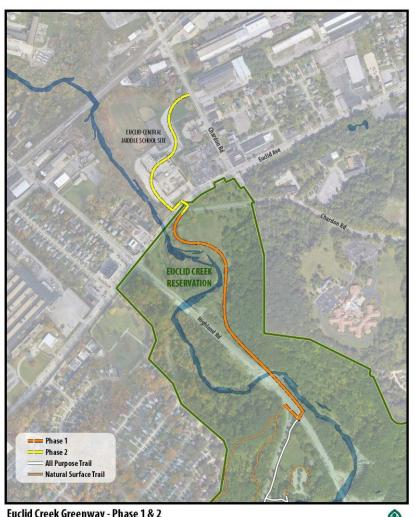
- Slavic Village Downtown
  Connector (Ph. 2N)
  (RL-13)
- Iron Court/Opportunity
  Corridor
  Connector (RL-14)
- Morgana Run Booth Extension (CG-7)
- Euclid Creek Greenway (Ph. 2N (3 +4)) (CG-11)



### **Euclid Creek Greenway**









EUCLID CREEK EUCLID CREEK GREENWAY PHASE 1 UNDER CONSTRUCTION

EUCLID CREEK

RAISE GRANT - EUCLID CREEK GREENWAY PHASE 2 NORTH

Cleveland Metroparks AUGUST 20



# Cleveland Lakefront Bikeway – E. 9<sup>th</sup> to E. 55<sup>th</sup>





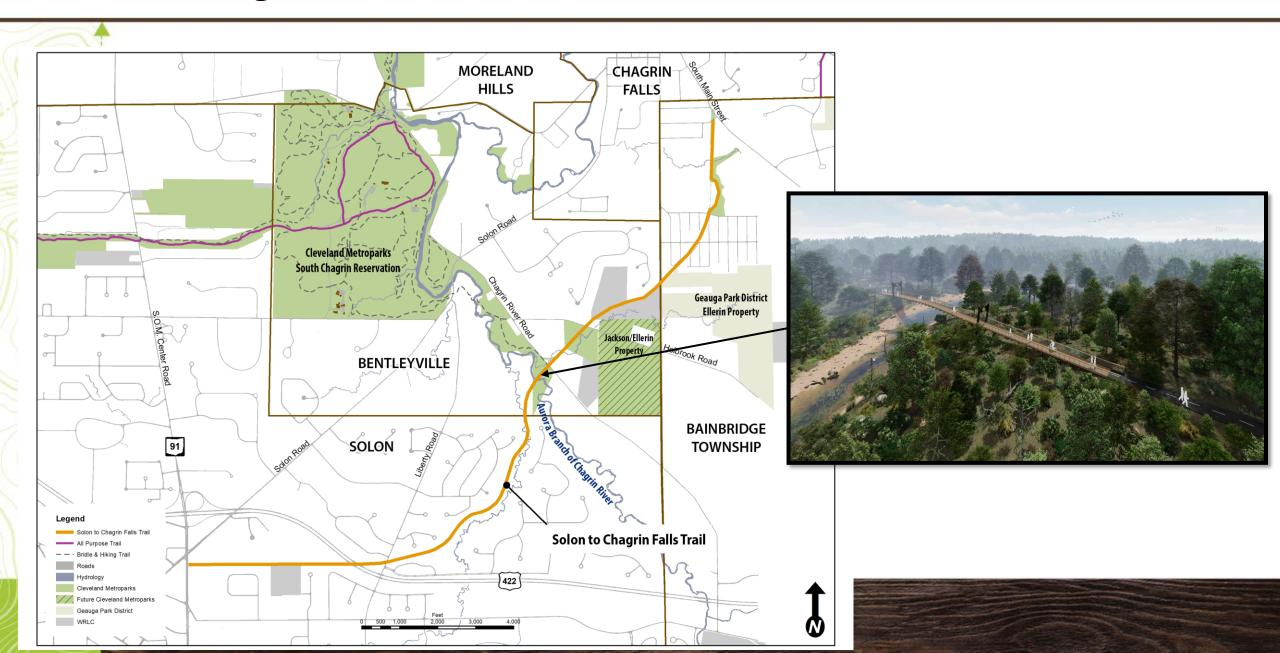
Existing: SR-2 Loop Ramp to Aviation HS



Existing: Aviation HS Parking Lot

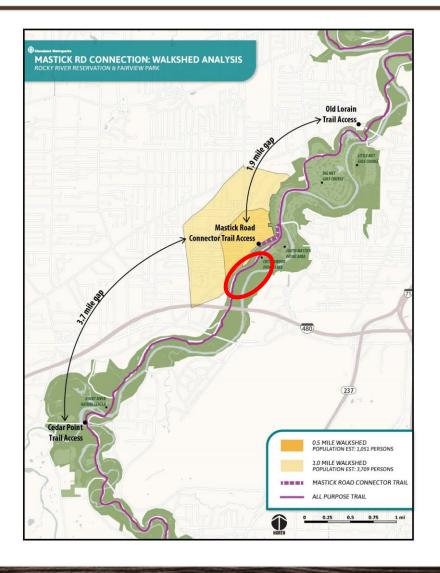


### **Solon to Chagrin Falls Connector Trail**



#### Fairview Park - Mastick Road Connector Trail







# **West Creek Greenway**



West Creek Greenway Broadview Connector

West Creek Reservation 0 250 500 ft





#### **Old Lorain Connector**



#### **Project Partners:**

- Cleveland Metroparks
- City of Cleveland and Ward 17 Councilperson Charles Slife
- West Park Kamm's Neighborhood Development (WPKND)
- Cuyahoga County Council

The partners are working together to improve off-road connections to Rocky River Reservation for walkers, runners, bicyclists, individuals with mobility challenges, and families with strollers. Current access to the park near Old Lorain Road is difficult due to the steep slopes and narrow roadway. A study funded by the City of Cleveland and managed by Cleveland Metroparks prepared preliminary engineering plans for a proposed APT. The partners are seeking funding for implementation.



# **Garfield Heights - Garfield Boulevard**

#### **Garfield Boulevard Trail & Green Infrastructure**











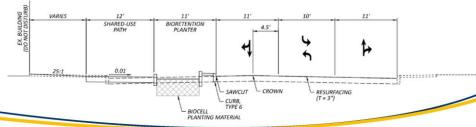


#### E. 85TH STREET TO E. 90<sup>TH</sup> STREET

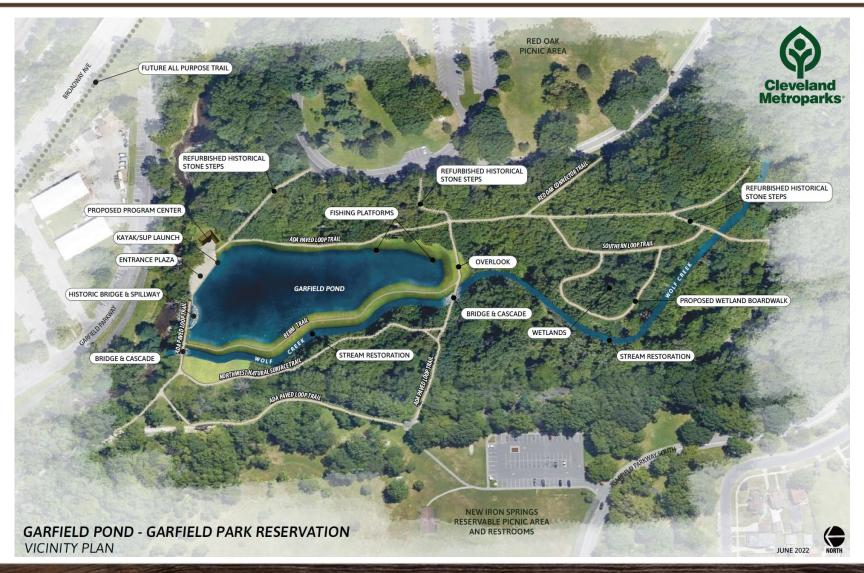


























### Wallace Lake - Mill Stream Run Reservation



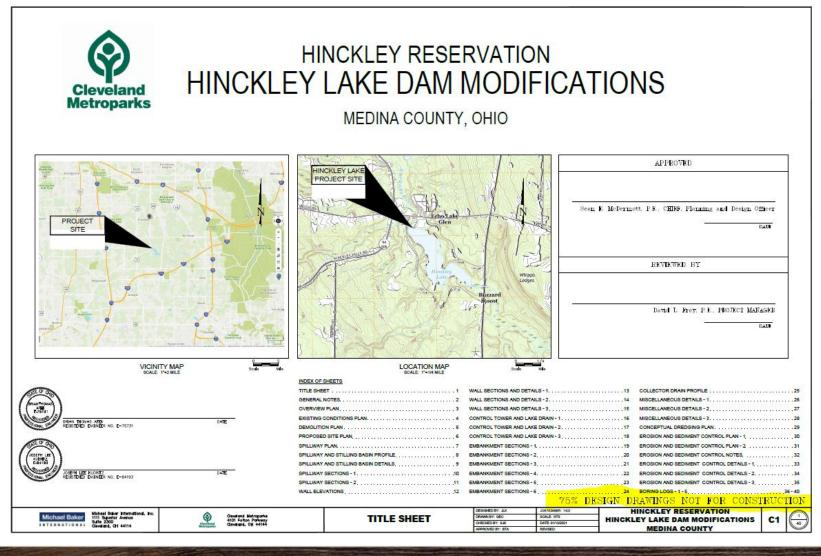


## **Wallace Lake – Mill Stream Run Reservation**





# **Hinckley Dam**



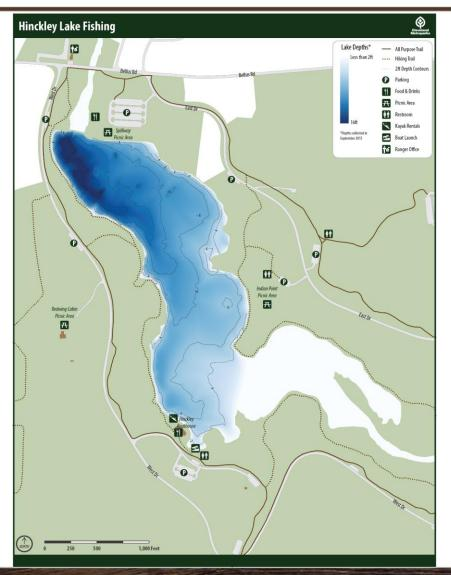


# **Hinckley Dam**





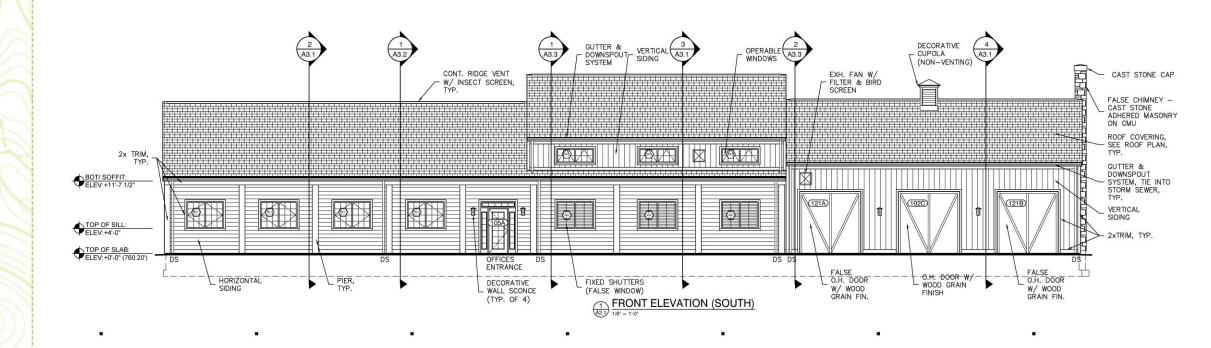
# **Hinckley Dam**







### **Manakiki Golf Course**





# **Management Centers**



**Preliminary South Chagrin Management Center** 

Not To Scale

October 2021

South Chagrin Reservation





### **Natural Surface Trails**

- My Mountain Trail
- Byers Pond loop
- West Creek Parmadale Mountainbike Trail Extension
- Wordens and Whipps Ledges Rehabilitation
- Henry Church Rock Trail Restoration-Phase 2
- Forest Loop Rehabilitation
- Euclid Creek Eastern Ledge Trail-Phase 2
- Fort Hill Trail Network-Phase 2
- Wargo Farm Trail



BEDFORD RESERVATION: WARGO FARM TRAIL PROJECT IN GARFIELD HEIGHTS

CLEVELAND METROPARKS

CT 2022





#### **Stormwater Retrofits**

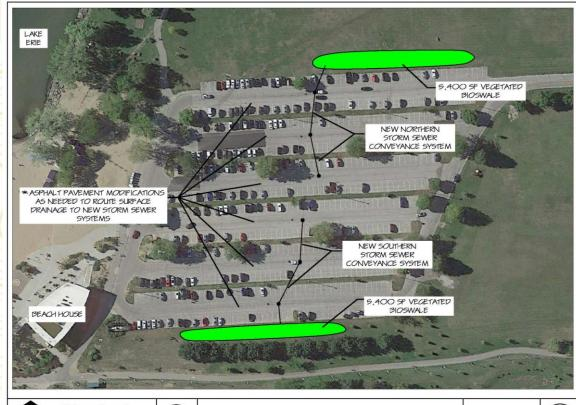
Edgewater Park

Lakefront Administration

**Euclid Beach** 

1,000 SF VEGETATED BIOSWALE FOR PAVEMENT AND RESTROOM ROOF

**Dunham Park** 





Cleveland Metroparks

NEW STORM SEWER . CONVEYANCE SYSTEM



GREEN INFRASTRUCTURE IMPROVEMENTS LAKEFRONT ADMINISTRATION BUILDING



ASPHALT PAVEMENT MODIFICATIONS AS NEEDED TO ROLITE SURFACE DRAINAGE TO NEW BIOSWALES

1,100 SF VEGETATED BIOSWALE FOR PAVEMENT AND BLOG ROOF







**GREEN INFRASTRUCTURE IMPROVEMENTS EDGEWATER BEACH HOUSE** 









2,100 SF VEGETATED BIOSWALE FOR PAVEMENT DRAINAGE



#### **Zoo 150**



# **Tropical Bears**



## **Primate Forest**





### **Zoo Front Entrance**





# **Grey Kangaroo Barn**





# **Zoo Concession Improvements**



