

#### **Euclid Creek Reservation Connections**

- Cleveland Metroparks-led Projects:
  - Euclid Creek Greenway
  - Euclid Creek
     Reservation Eastern
     Connector Trail
- Other Adjacent Planning & Projects:
  - Cuyahoga County Lakefront Public Access Study
  - NOACA-led regional Transportation for Livable Communities Initiative (TLCI) Studies
  - E. 185<sup>th</sup> Rehabilitation & Streetscape Project





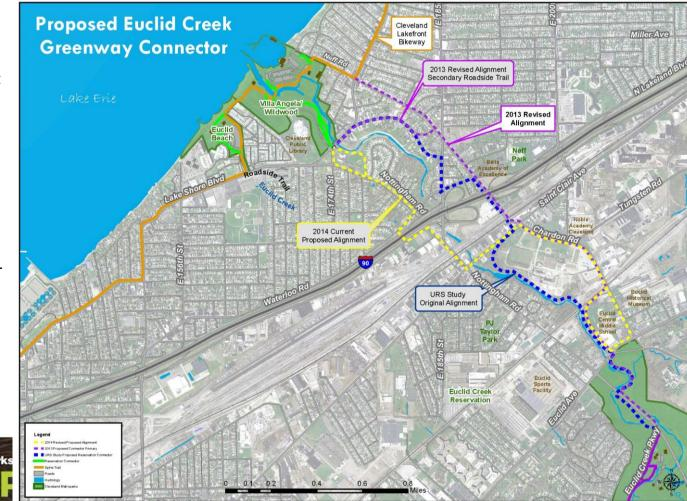


## **Euclid Creek Greenway**

- Connector between lakefront & southern portions of Euclid Creek Reservation
- Route revisions in 2013 & 2014

#### Planning Precedent:

- Cuyahoga County Greenprint (2002)
- Trails for Ohioans Statewide Trail Plan (2005)
- Lower Euclid Creek Greenway Plan (2007)
- Eastside Greenway Plan (2015)
- Euclid Creek Reservation Master Plan (2015)
- Lakefront Reservation Master Plan (2019)
- Emerald Necklace Trail Bicycle and Pedestrian Trail Crossing Study (2019)
- Cuyahoga Greenways Plan (2019)

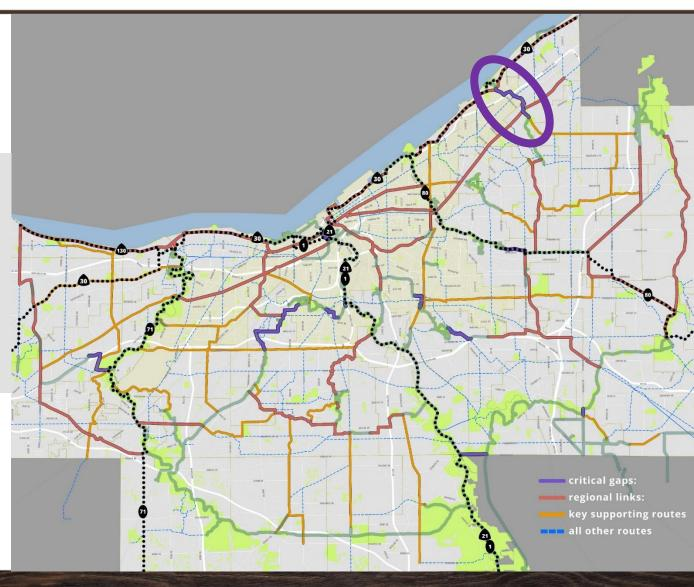




## Cuyahoga Greenways Plan

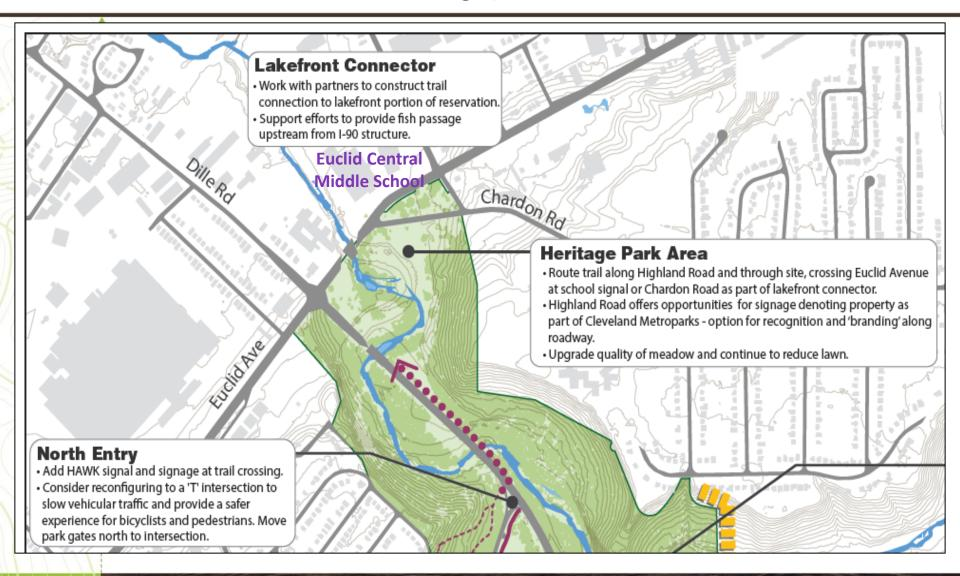


- Critical Gaps
  - > 12 Projects (14 mi.)
- Regional Links
  - > 27 Projects (132 mi.)
- Key Routes
  - > 30 Projects (111 mi.)
- Supporting Routes
  - > > 350 mi.

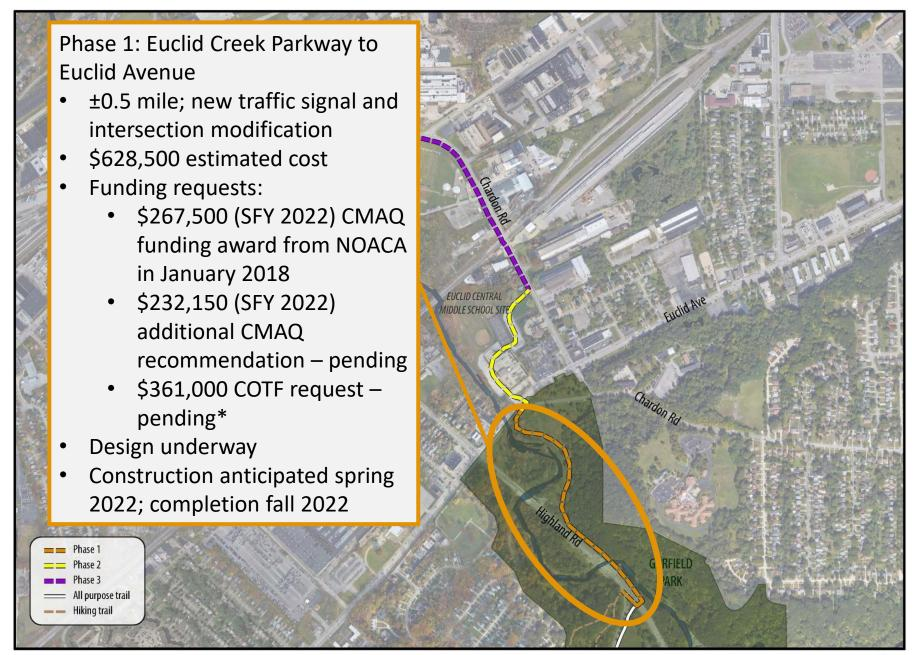




## Reservation Master Planning (2015 & 2019)



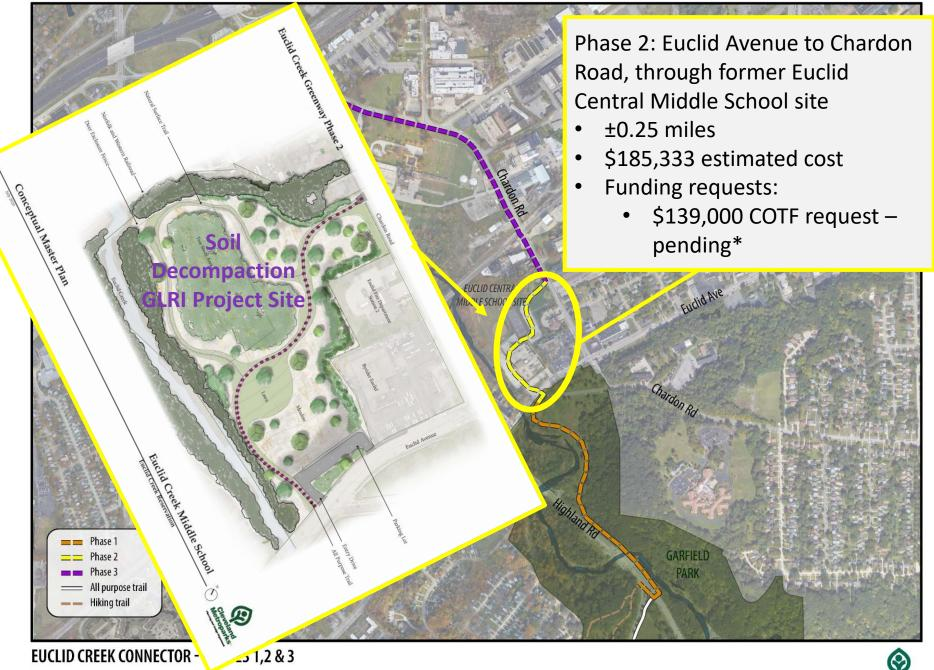




**EUCLID CREEK CONNECTOR - PHASES 1,2 & 3** 

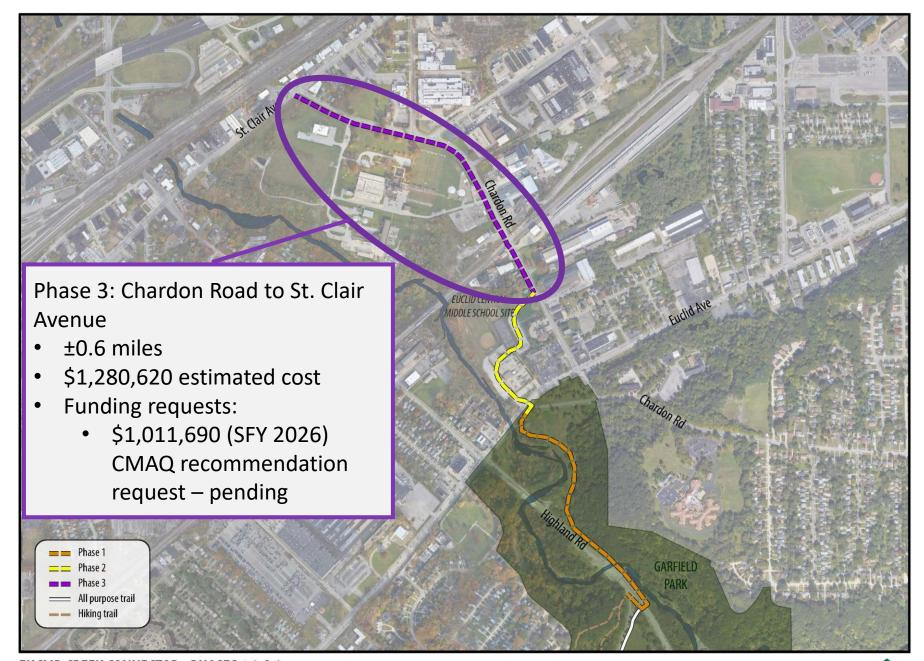


CLEVELAND METROPARKS MAY 2021



Cleveland Metropark

CLEVELAND METROPARKS MAY 2021

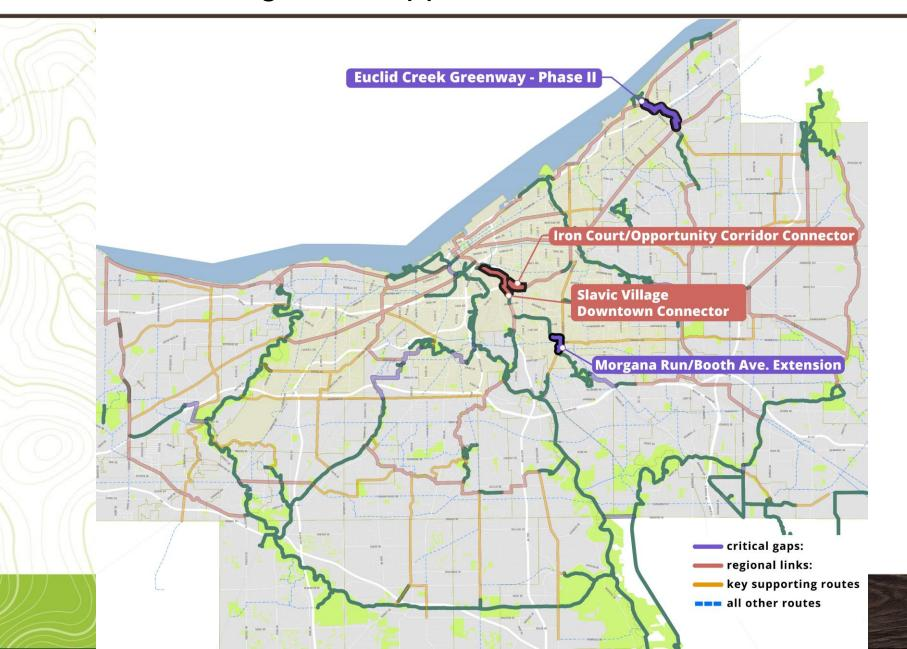


**EUCLID CREEK CONNECTOR - PHASES 1,2 & 3** 

Cleveland detroparks

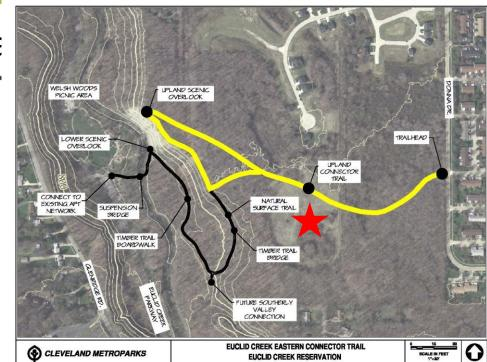
CLEVELAND METROPARKS MAY 2021

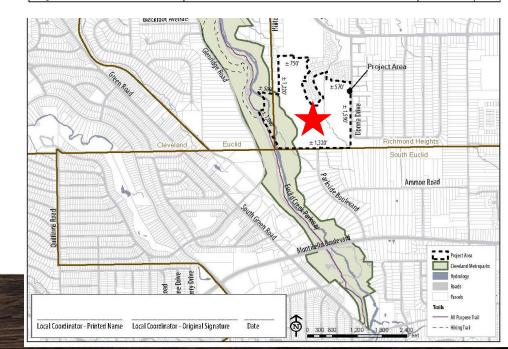
## **RAISE Planning Grant Application**



### **Euclid Creek Reservation Ea**

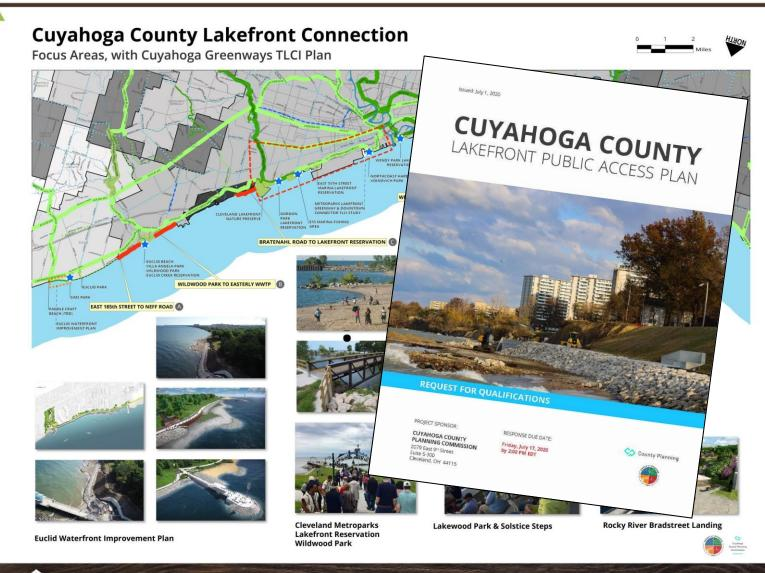
- Connects K. Hovnanian property (acquired in 2018) to Welsh Woods Picnic Area
- \$138,765 in Recreational Trails Program funding
  - 3,300 If all purpose, ADA-accessible loop trail
  - Overlook deck
- Connects to a 2,000 If aggregate hiking trail along the ridgeline down to a pedestrian cable suspension bridge to span Euclid Creek to Welsh Woods Picnic Area





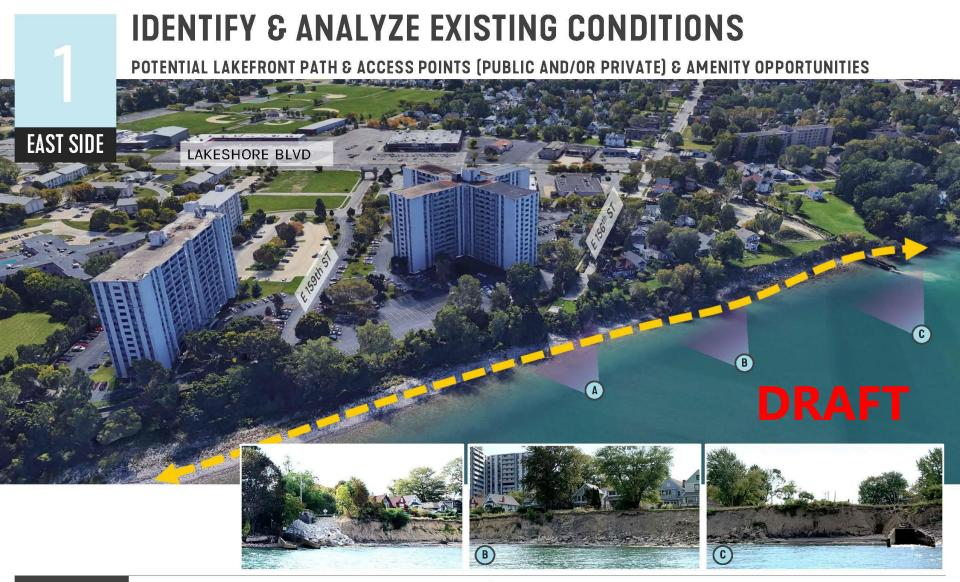


## Cuyahoga County Lakefront Public Access Plan



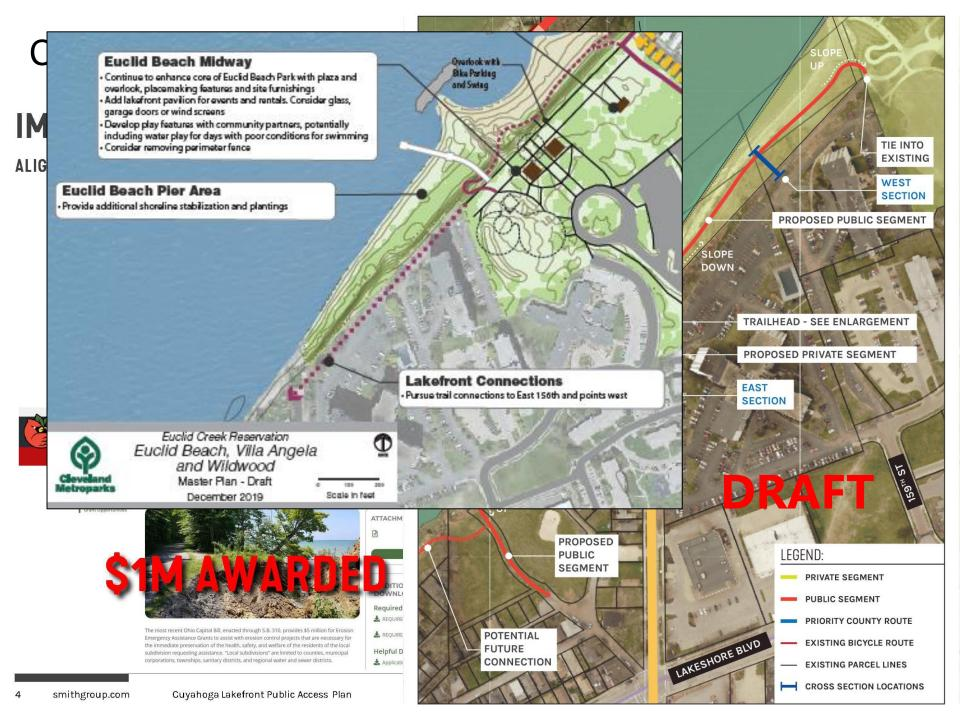


## Cuyahoga Lakefront County Public Access Plan - DRAFT





smithgroup.com



## NOACA Regional TLCIs

# **BACKGROUND**

2020 TLCI Planning Study Recommendations							
Project Sponsor	Project Name	Total Project Cost		NOACA Funding Requested		NOACA Recommended Funding	
Recommended Projects							
NOACA	<b>Downtown Cleveland Transportation Connectivity Study</b>	\$	250,000	\$	250,000	\$	250,000
NOACA	Regional Lakefront Transportation Connections Study	\$	250,000	\$	250,000	\$	250,000
NOACA	Regional Metroparks Trails Transportation Connections Study	\$	250,000	\$	250,000	\$	250,000
TOTAL		\$	750,000	\$	750,000	\$	750,000








## East 185<sup>th</sup> Street Rehabilitation Project

The proposed improvements on East 185th Street from Nottingham Road to Lake Erie

- Asphalt resurfacing of roadway pavement
- Streetscape improvements
- Sharrows on E. 185<sup>th</sup> Street
- Part 1 Design Pawnee Avenue to Lake Erie (Euclid & Cleveland)
- Part 2 Design Nottingham Road to Pawnee Avenue (Cleveland)
- Estimated Construction Cost \$11,590,700
- www.east185streetscape.com



East 185th Street Location Map

