LAKEFRONT GREENWAY and DOWNTOWN CONNECTOR STUDY







December 3, 2015







Agenda

- Project Background
- Preferred Trail Alignment
- Existing & Proposed Crossings
- Neighborhood Connections
- Preliminary Project Phasing
- Next Steps & Public input





Study Area



Goals and Objectives

Goals:

- Improve North and South Marginal Roads for travel by bicyclists and pedestrians
- Strengthen connection between lakefront, downtown, and near eastside neighborhoods

Objectives:

- Establish a lakefront greenway Marginal Road corridor
- Create north-south connections to the Lakefront Greenway
- Facilitate east-west connectivity





Plan Development Process

- Project Scope, Goals & Objectives
- Existing Conditions Assessment
- Concept Development
- Concept Evaluation and Feasibility
 Assessment
- Recommendations
- Steering Committee Meeting 4
- Report

Community Engagement

Concept Development

- Steering Committee Meeting 1
- Project Team Workshop
- Steering Committee Meeting 2
- Public Meeting #1 (March 2015)

Concept Evaluation & Assessment

Steering Committee Meeting 3

Recommendations

- Public Meeting #2 (June 2015)
- Steering Committee Meeting 4 (July 2015)





Project Team

Project Sponsors

Amy Snell - GCRTA

Ryan Noles - NOACA

James Amendola – St. Clair Superior CDC
Michael Fleming – St. Clair Superior CDC
Bobbi Reichtell – Campus District
Tom Starinsky – Historic Warehouse District &
Gateway District

Consultant Team

Jim Shea – Michael Baker Intl.
Kim Guice – Michael Baker Intl.
Michelle Johnson – Environmental Design Group
Jeff Kerr – Environmental Design Group
Travis Mathews – Environmental Design Group

Steering Committee

Radhika Reddy - Ariel Ventures
Ren Camacho - Cleveland Airport Systems
Arthur Schmidt - Cleveland City Planning
Sharonda Watley - Cleveland City Planning
Linda Sternheimer - Cleveland Cuyahoga County Port
Authority
Ed Rybka - Cleveland Lakefront Development
Kelly Coffman - Cleveland Metroparks
Sara Burns Maier - Cleveland Metroparks

Melissa Thompson - NOACA

Mark Coffin - property owner

John Motl - ODOT District 12 Planning

Brian Blayney - ODOT Dist. 12, Traffic Engineering

Scott Knebel - LJB

April Bleakney - Resident, Campus District

Rachel DuFresne - Resident, Campus District

Maureen Haden - Resident, St. Clair Superior

Jim Kastelic - Trust for Public Lands

Larry Orlowski - Lakeside Yacht Club

Barb Clint - YMCA & Bike Cleveland

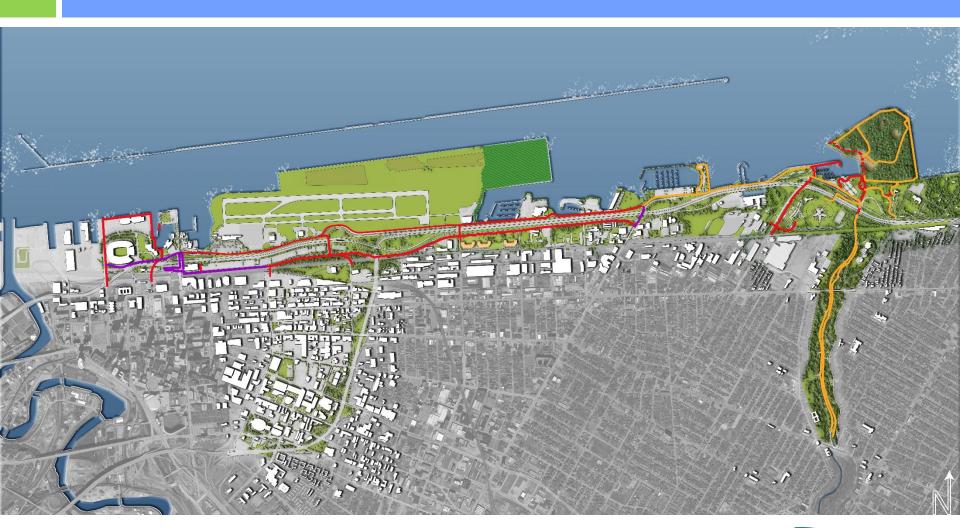




Overall Site Plan

Proposed

Existing





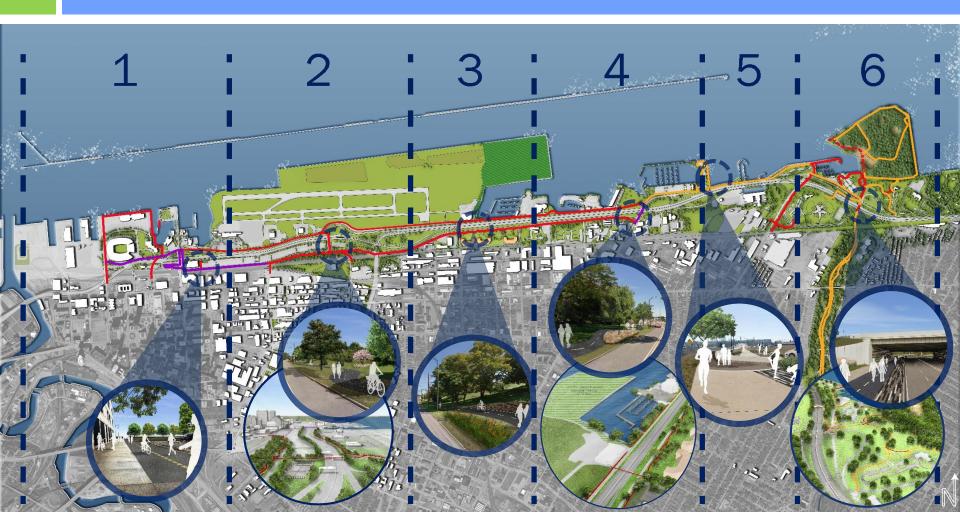


Trail & Greenway Segments

Proposed

Existing

On Road







Segment 1

Proposed

Existing










Muni Parking Lot





Muni Parking Lot





Muni Parking Lot

Before -



After



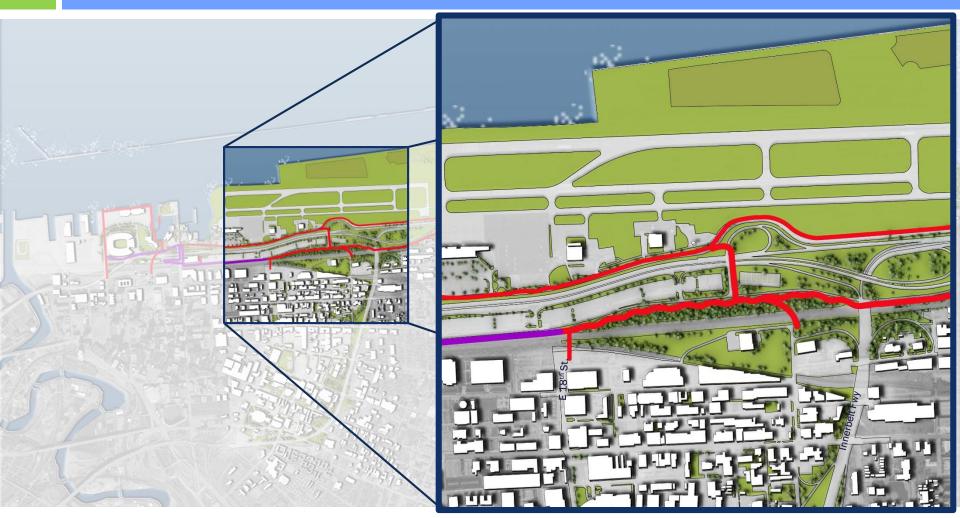




Segment 2

Proposed

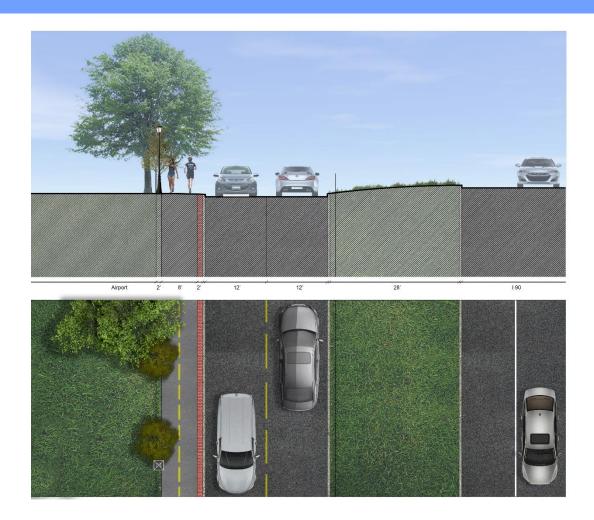
Existing








North Marginal Trail







North Marginal Trail





North Marginal Trail





South Marginal Trail





South Marginal Trail





Downtown

Proposed

Existing







Campus District On-Road **Lakefront Bicycle Connections**

Campus District Connectivity






Campus District Connectivity





Campus District Connectivity

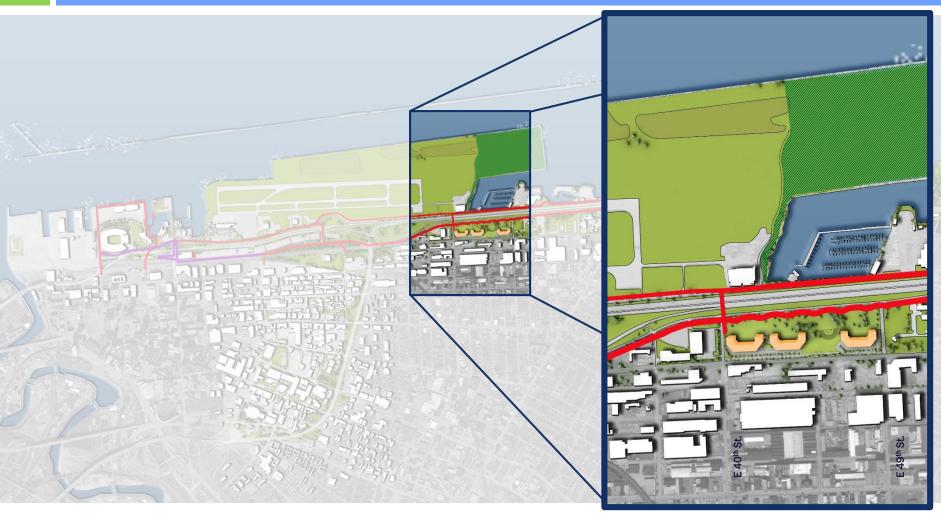




Segment 3

Proposed

Existing







South Marginal Trail





South Marginal Trail



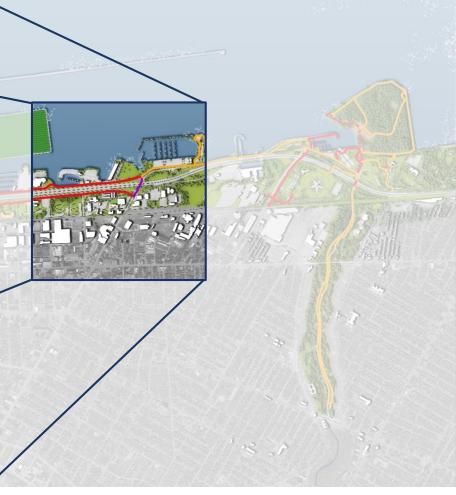


Segment 4

Proposed

Existing









South Marginal Trail





South Marginal Trail



CDF Development - Phase I

Proposed

Existing

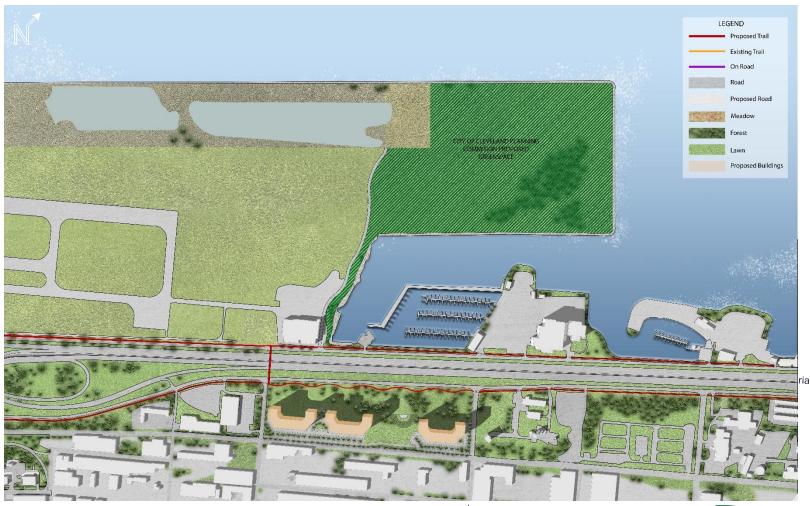


CDF Development - Phase II

Proposed

Existing

On Road



rial Shoreway

Michael Baker



CDF Development - Phase II

Proposed

Existing



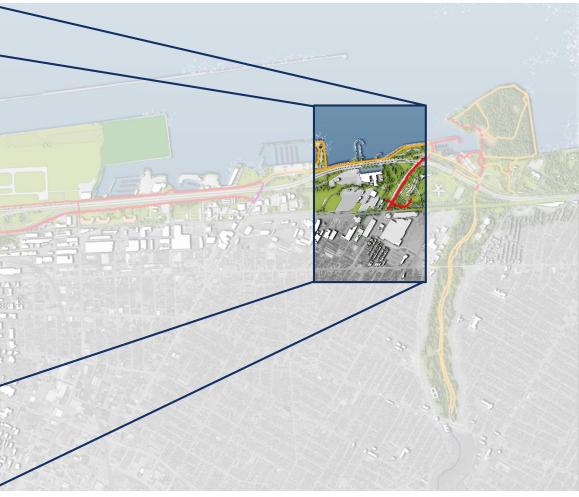


Segment 5

Proposed

Existing









North Marginal Crossing





North Marginal Crossing





Segment 6

Proposed

Existing







E 72nd Street Existing






E 72nd Street Roundabout



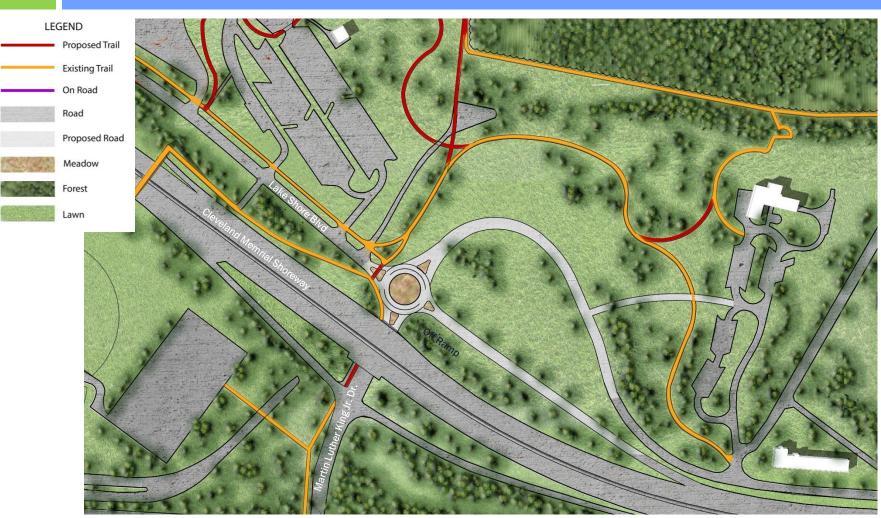


Martin Luther King Jr. Dr. Existing





Martin Luther King Jr. Dr. Roundabout





MLK Underpass Existing




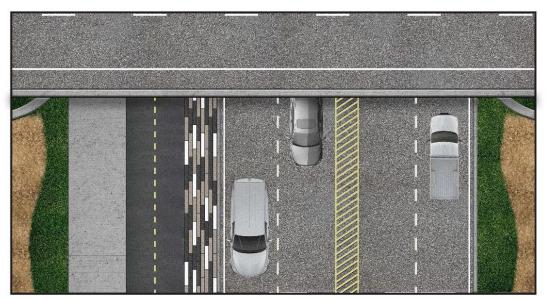
Before





MLK Underpass









MLK Underpass



Before





MLK Underpass - Day



After





MLK Underpass - Night



After





Lakefront Nature Preserve

Proposed

Existing

On Road



Lakefront Nature Preserve

Proposed

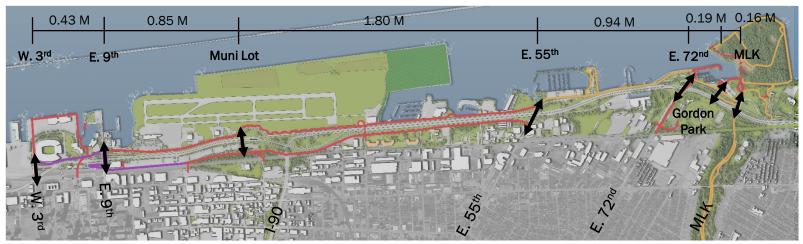
Existing

On Road





Existing North-South Connections




	Mobility			Property Impacts				Public Comment		Implementation		
	Improves Pedestrian Mobility	Improves Vehicular Mobility	Improves Lakefront Access	Institutional/ Business	Burke Lakefront Airport	ОДОТ	Freight Rail	Project Stakeholders	General Public	Environmental Impacts	Costs	Further Study?
Improvements to Existing Crossings												
West 3 rd Street												
East 9 th Street												
Muni Lot Bridge												
East 55 th Street												
East 72 nd Street												
Gordon Park Pedestrian Bridge		N/A										
MLK (Lake-to-Lakes Trail)												

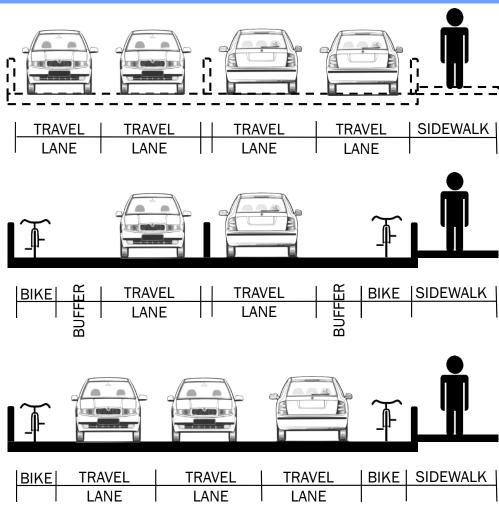
Michael Baker



West 3rd Street











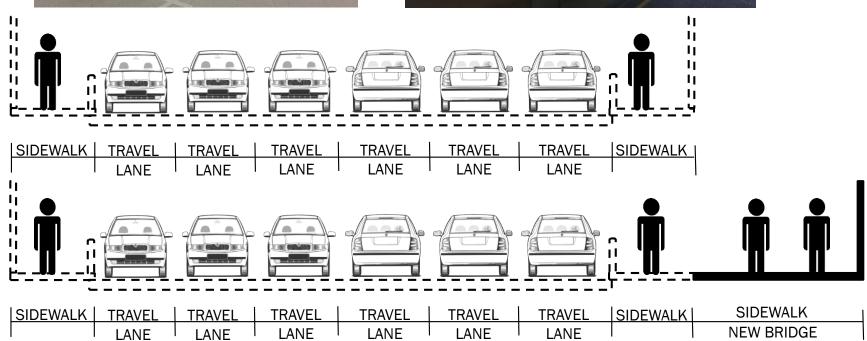
East 9th Street





Michael Baker

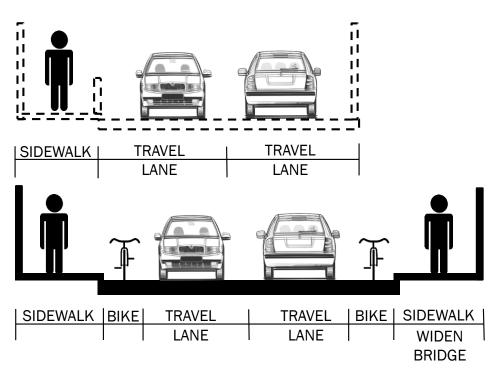
Environmental Design Group



Muni Lot Bridge













Muni Lot Bridge





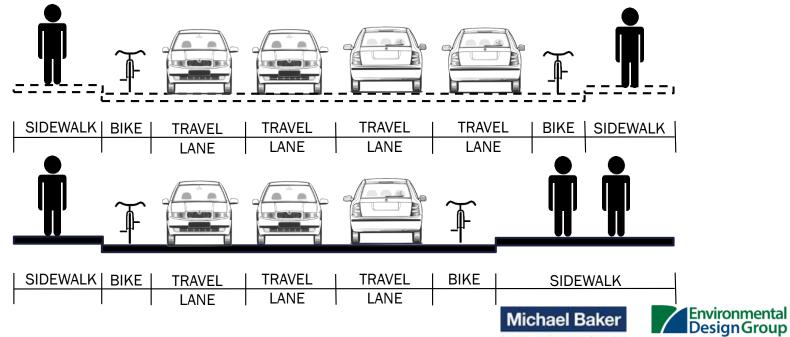


East 55th Street





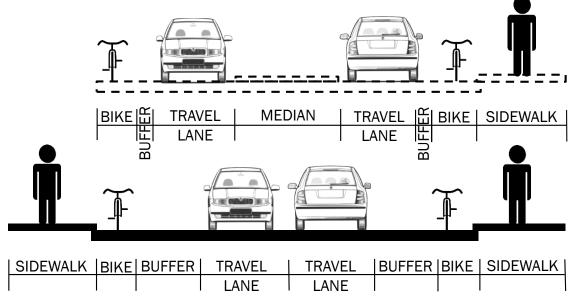
INTERNATIONAL



East 72nd Street











MLK (Lake-to-Lakes Trail)





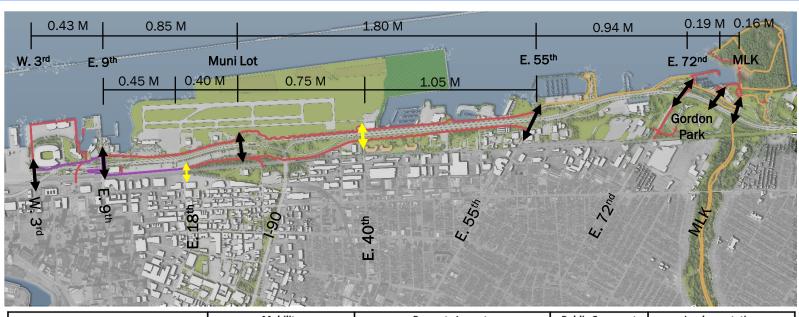


- I-90 underpass
- Uncomfortable for bikes & peds
- Lake-to-Lakes Trail ends south of underpass





Proposed North-South Connections




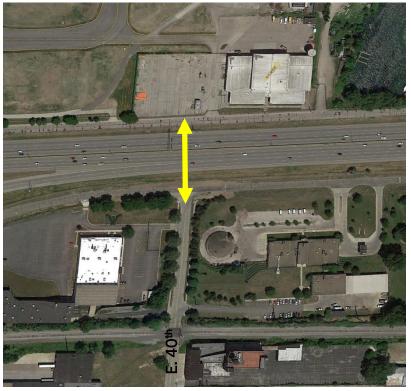
	Mobility			Property Impacts				Public Comment		Implementation		
	Improves Pedestrian Mobility	Improves Vehicular Mobility	Improves Lakefront Access	Institutional/ Business	Burke Lakefront Airport	ОДОТ	Freight Rail			Environmental Impacts		Further Study?
Proposed Crossings												
East 16 th Street to N. Marginal / to S. Marginal	00	N/A	00			0	••	•0	00	00		••
East 18 th Street to N. Marginal / to S. Marginal	00	N/A	00	••		0	••	••	00	00		
East 40 th Street		N/A										
East 49 th Street		N/A										





Proposed North-South Connections East 18th Street & East 40th Street









Proposed North-South Connections









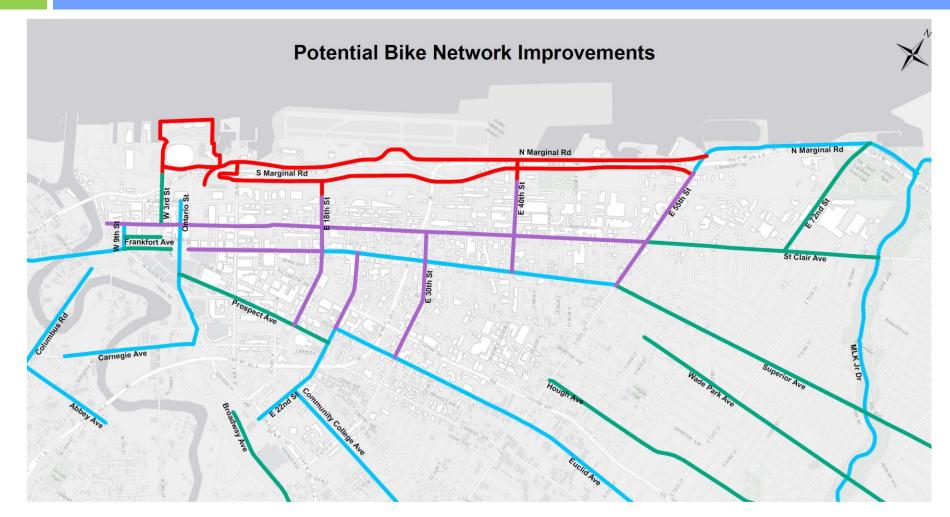








East-West Connections







ODOT Safety Study

ODOT safety study

- E.72nd Street & MLK interchange areas
- E.55th Street interchange area









Preliminary Project Phasing

Short Term

- Preferred Trail Alignment Construction along North and South Marginal
- MLK Lake to Lakes Connections
- North Marginal West End Enhancements
- Medium Term
 - Improvements to Existing Crossings
- Long Term
 - Construction of Proposed Crossings





Plan Development: Next Steps

Concept Development

- Steering Committee Meeting 1
- Project Team Workshop
- Steering Committee Meeting 2
- Public Meeting #1 (March 2015)

Concept Evaluation & Assessment

Steering Committee Meeting 3

Recommendations

- Public Meeting #2 (June 2015)
- Finalize Recommendations
- Steering Committee Meeting 4 (July 2015)
- Prepare Report





Plan Development: Next Steps

- Concept evaluation & feasibility assessment
- Develop recommendations
- Present recommendations (public mtg June 2015)
- Prepare report





THANK YOU!





