

# TRAILS AND GREENWAYS TRAIL MATRIX ~ 2014 UPDATE



### Trail Matrix - Trail Attributes

#### TRAIL ATTRIBUTES Type of Trail/Potential Popularity (choose all relevant) Regional/Statewide Park District/Countywide Local Community Benefit (choose all relevant) Filling "gap" in CM Trails or Regional Trails Links to CM Connect CM to urban core Opportunity to reach under-served areas Link CM to Adjacent Park Districts/Trails High visibility of trail/trailheads/community identity Uses (choose all relevant) Potential commuter route Fills recreational need (mountain bike, water trail, etc.) Trail off-public roadways Draw non-recreation users(wildlife viewing/photography) Connects CM to community recreation/education facilities Trail Experiences (choose all relevant) Provides a destination Scenic/natural/vistas or urban funky experiences Known Challenges (choose all relevant) Wayfinding - easy/direct route to follow Ease of parking and access to trail Significant site issues (slopes, soils, terrain, drainage) Cultural/historic sites Variety of habitats/sights/views/overlooks Length of Trail (choose one) >3 miles 1 to 3 miles < 1 mile

#### Population Within One Mile of Trail (choose one) >25,000 (or considered a regional/statewide trail) 10,000 - 25,000 < 10,000 Community Support/Partnerships (choose all relevant) Regional and/or Statewide Support County/Park District Support Local Support and meshes with community goals/plans Partnerships agreed to cost share studies/construction Known major opposition Planning (choose one) Planning & design complete & meshes w/CM vision/design Planning complete & meshes with CM vision Planning in process No planning or does not mesh w/CM vision & design Ease of Implementation (choose one) Relatively easy implementation (CM property/crews) Some difficulties, but nothing significant Plan not implementable as conceived/some redesign Difficult implementation (ex: railroads/adverse

owners)

areas)

No/minimal challenges

Ownership not secured

Perceived safety concerns/isolation

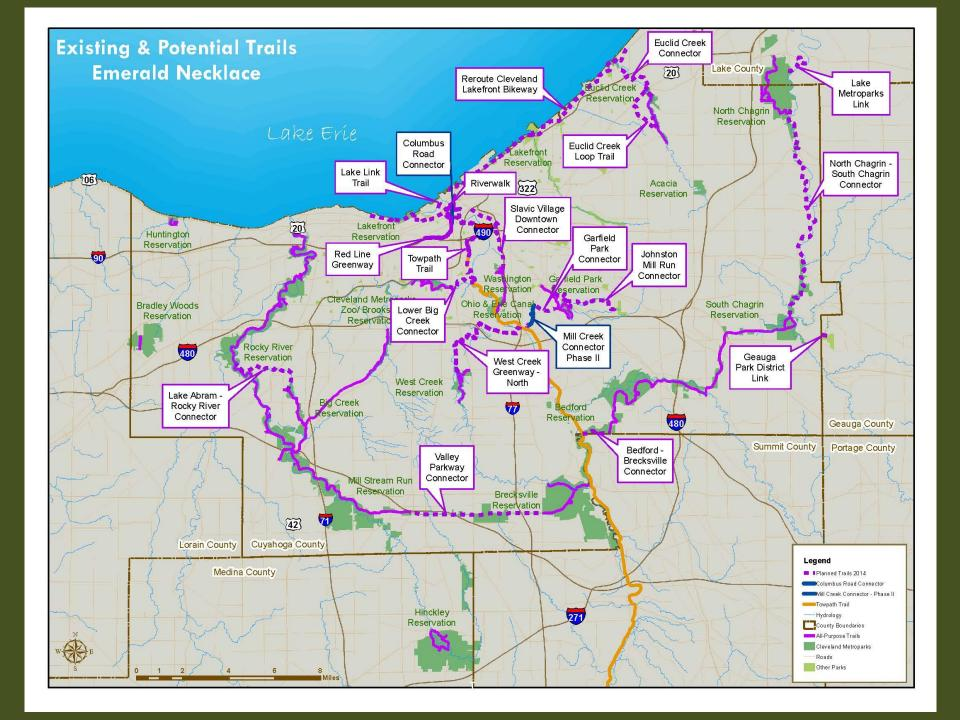
Traffic congestion/several street crossings

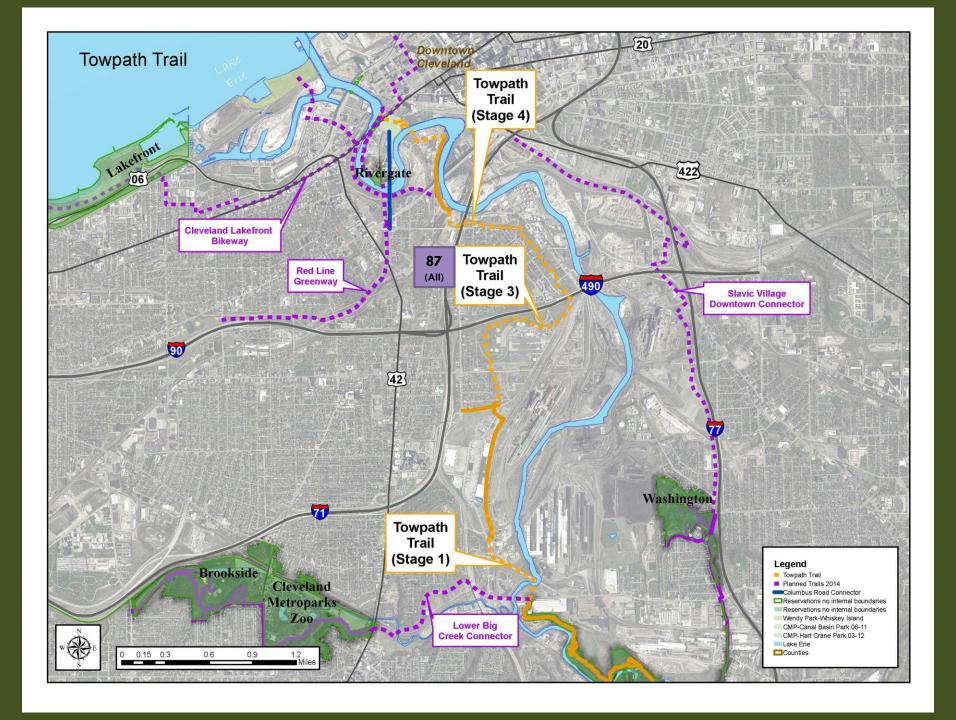
Environmental (brownfields; contaminated)

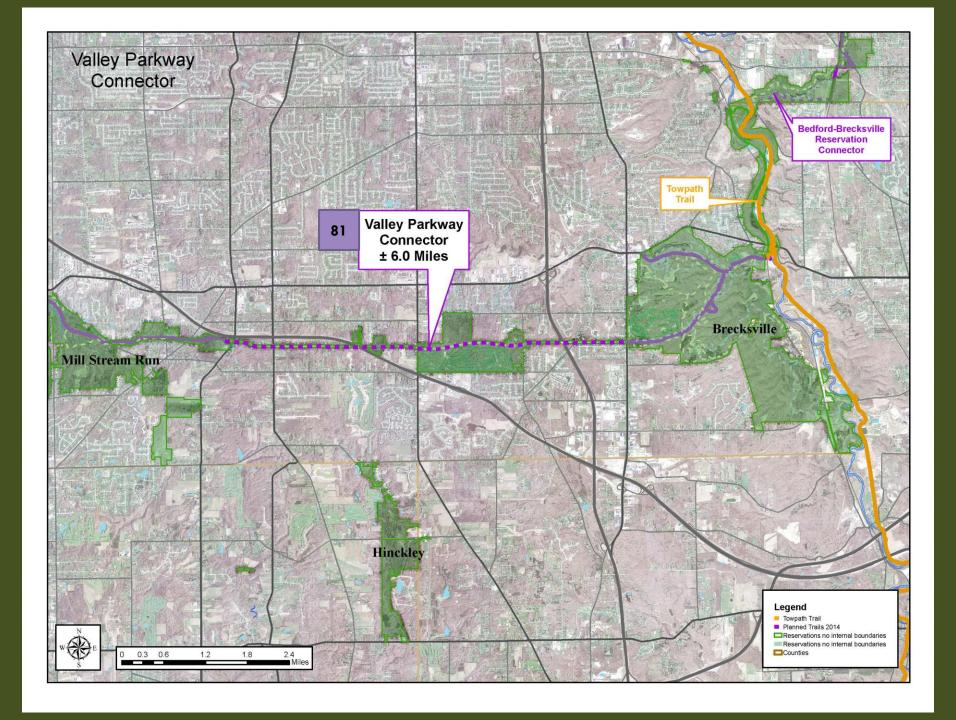
Not compatible with natural resources (sensitive

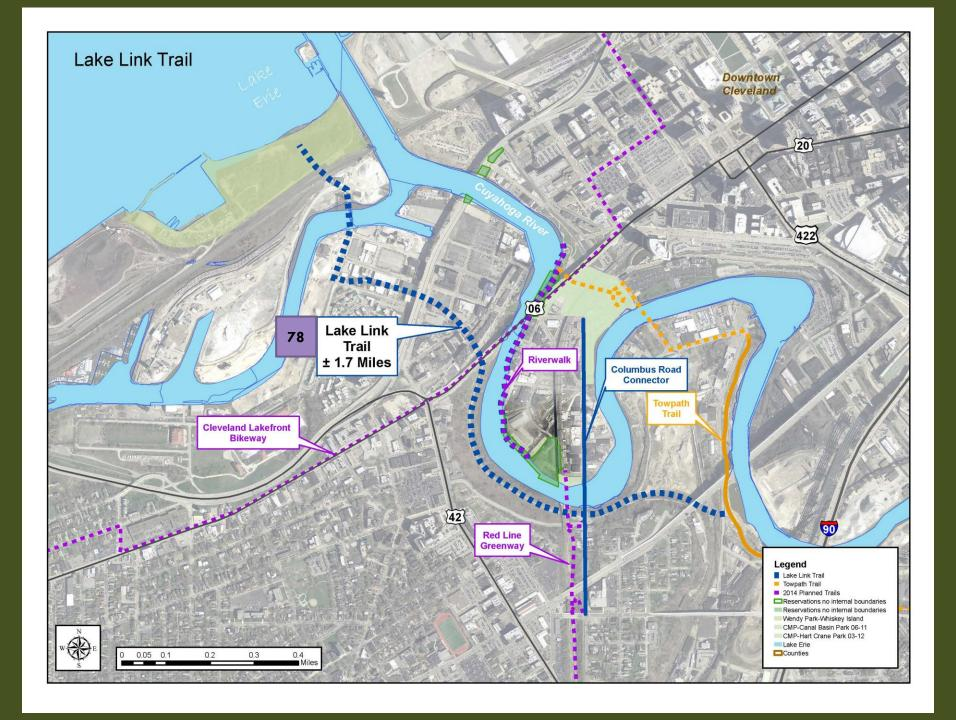
#### Costs - Acquisition (choose one) No acquisition needed (CM lands/completed/No CM\$) Minimal acquisition/probable donations Estimated acquisition cost to CM < \$75,000 Estimated acquisitions to CM > \$75,000Costs - Construction (choose one) Fully funded (grants/govt agencies/etc) Significant funding in place relative to project size Majority of work by CM staff/crews Potential for significant grant funding relative to project Trail built; requesting maintenance/sustainability Estimated construction costs to CM < \$250,00 Estimated construction costs to CM > \$250,000 Trail Infrastructure/Sustainability (choose one) Minimal trail sustainability issues 1-2 significant bridges/tunnels/boardwalk/retaining wall > 3 significant bridges/tunnels/boardwalk/retaining wall Maintenance/Operational Costs (choose one) Partnering agency willing to maintain Maintenance similar to existing CM trails Maintenance similar, but distant from CM facilities High due to site conditions (erosion/flooding/vandalism)

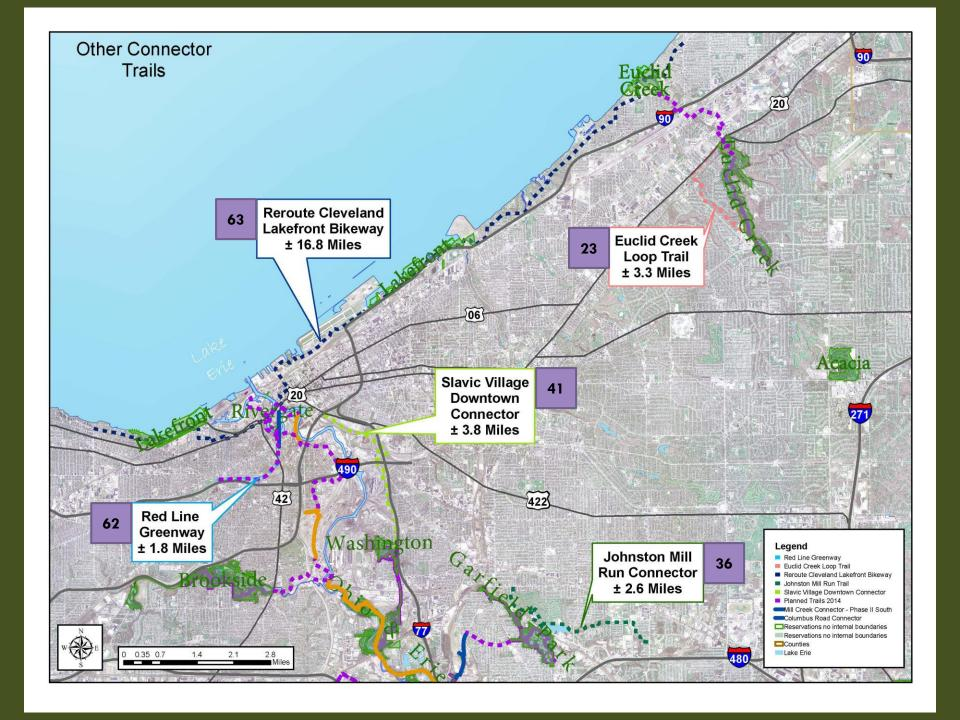


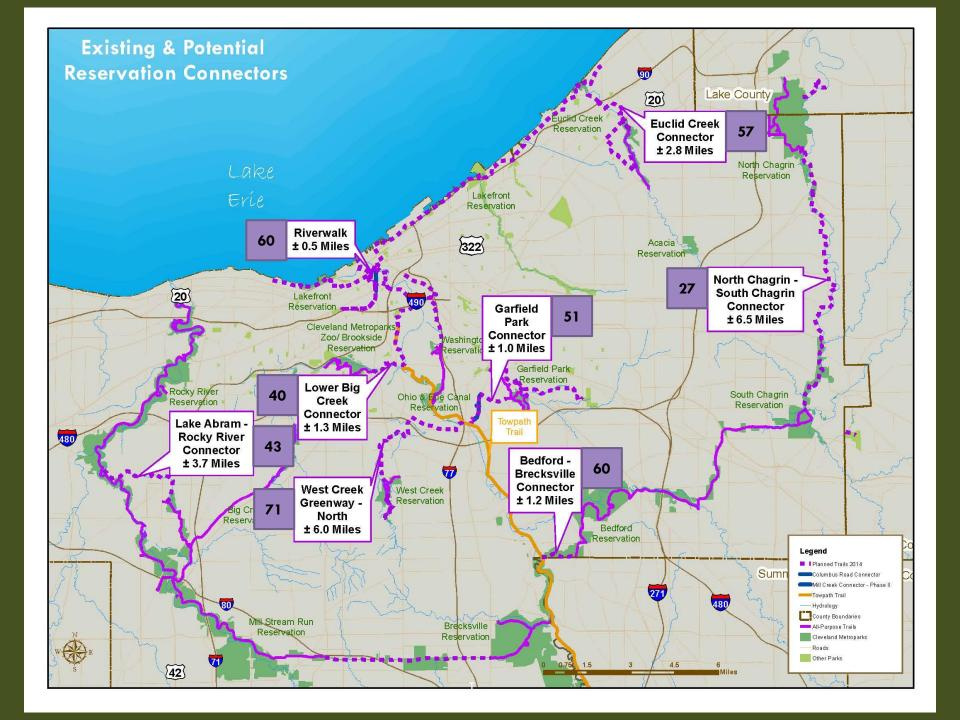


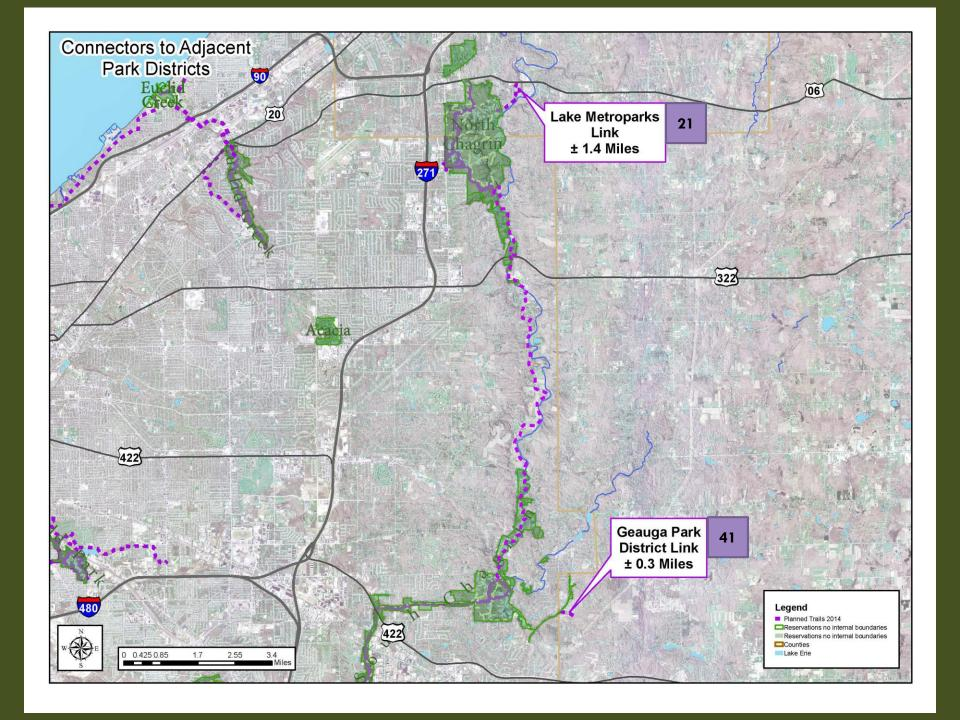


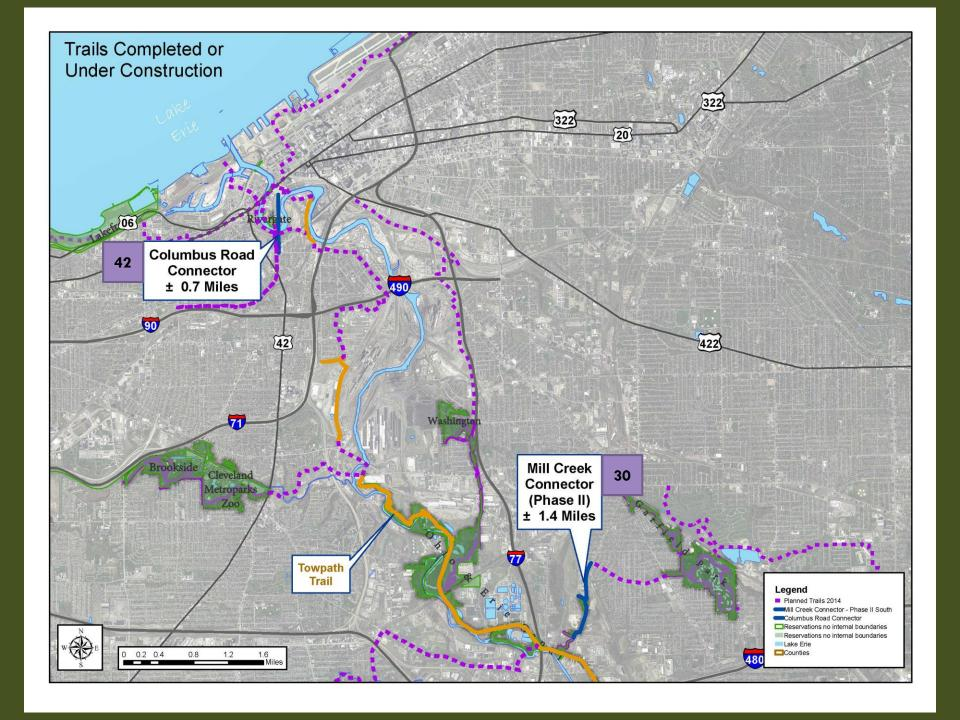












## Trail Matrix — Summary

```
Projects:
<u>'14</u>
       '13
87
       85
              Towpath Trail
              Valley Parkway Connector (Brecksville - North Royalton)
81
       79
              Lake Link Trail
78
       71
              West Creek Greenway Trail - North
71
       71
              Reroute Cleveland Lakefront Bikeway
63
       55
              Red Line Greenway (Viaduct to Zone Recreation)
62
       37
       62
              Riverwalk
60
              Bedford - Brecksville Reservation Connector
60
       60
              Euclid Creek Connector (Euclid Creek Reservation to Lakefront)
       52
57
              Garfield Park Connector (Garfield Blvd to Garfield Park Reservation)
51
       51
              Lake Abram - Rocky River Connector
43
       41
              Geauga Park District Link
       43
41
              Slavic Village Downtown Connector (Washington Reservation to E. 9th Steet; West of I-77)
       34
41
40
       39
              Lower Big Creek Connector (Zoo to Harvard Rd/Towpath)
              Johnston Run Connector (Garfield Park Reservation to Kerruish Park)
36
       35
27
       23
              North Chagrin - South Chagrin Connector
              Euclid Creek Loop
23
       28
              Lake Metroparks Link
21
       21
              Complete/Under Construction:
42
       49
              Columbus Road Connector
30
       35
              Mill Creek Connector (Phase II)
```





Division of Strategic Initiatives Chief Executive Officer Department

Donna L. Studniarz, Chief of Strategic Initiatives Sara Byrnes Maier, Senior Strategic Park Planner

