

# Planning Process

Work Session 1

Weds. Jan. 31st

Concept Charettes

Mar. 7<sup>th</sup> and 19<sup>th</sup>

Work Session 2

Concept 1 Tues. Mar. 27<sup>th</sup>

Work Session 3

Concept 2 Mon. June 25<sup>th</sup>

Leadership / Chiefs Review July

Outside Stakeholder Meetings

July / Aug / Sept

Draft to Board

August

Open Houses

September

Work Session 4 / Final Review November

Final to Board

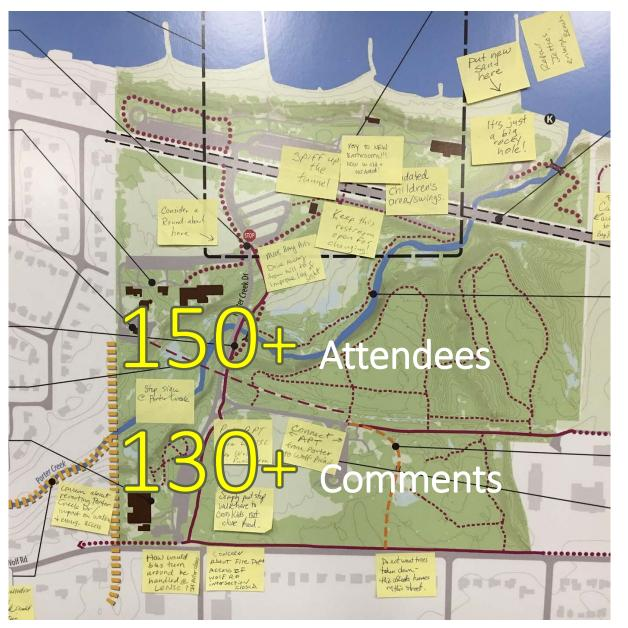
December 20<sup>th</sup>

34 Internal Experts

Visits to Leaders and Outreach to **Organizations** 

**5** Public Open Houses

### SEPTEMBER PUBLIC OPEN HOUSES



## 6995 TOTAL ACRES · 6.4 M RECREATIONAL VISITS IN 2017



## Overall Common Themes











**Trails** – bridle, APT, natural surface, mountain bike

Minimizing bike/horse/car conflicts along Valley Parkway (Mastick) and elsewhere

Better bike and pedestrian **connections**, particularly neighborhood links

Support for <u>resource protection</u> (Drake Rd., Bonnie Park, Mastick, Porter Creek)

Parking – capacity, horse trailers, location, impacts, storm water best practices

<u>Amenities</u> – facility improvements plus benches, overlooks, restrooms, drinking fountains, etc.



# CGW: Priority Projects (Full Route) Critical Gap Regional Link Key Route CGW: Regional Network (Detail) Regional Trail Existing Regional Trail Future Regional Bikeway CGW: Existing Off-Road

Other Off-Street: Existing



# HUNTINGTON Common Themes

### Optimize lakefront

Restroom and concession replacement / relocation

Lakefront accessibility (ramp to beach)

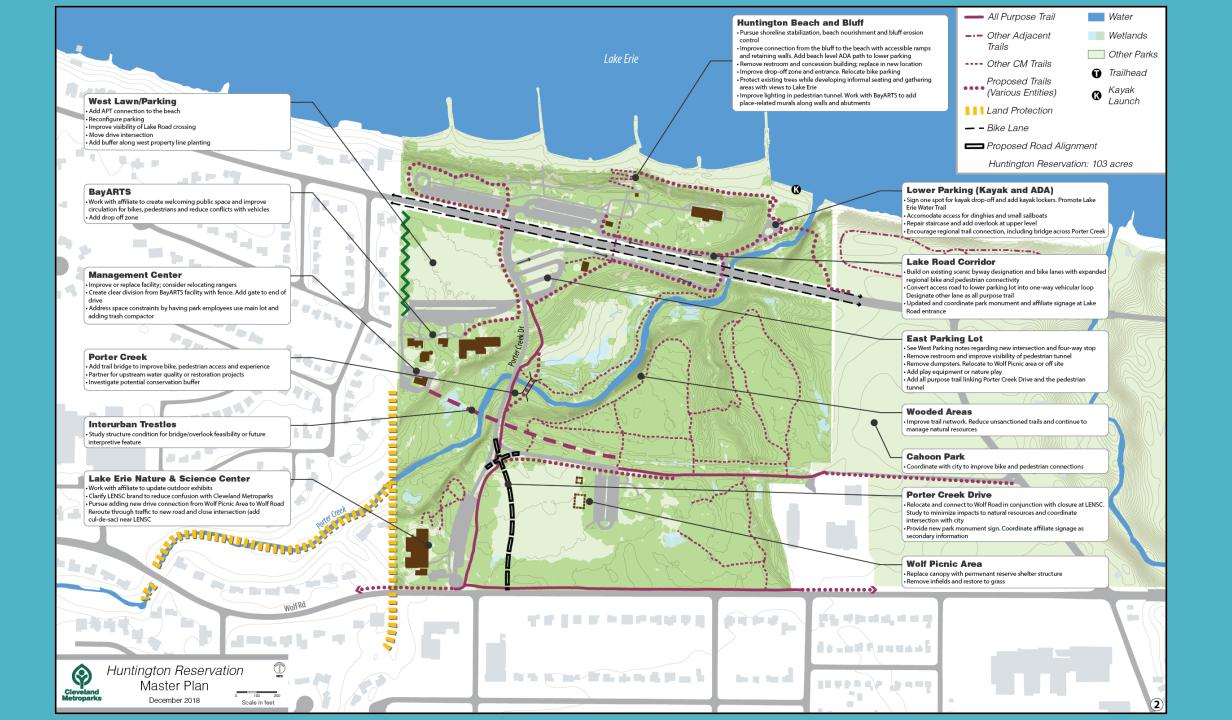
Beach stabilization / bluff stewardship

Paddler access

Better access for <u>bikes and pedestrians</u> through the park (bridges over Porter Creek, links to east, improved nature trails)

<u>Porter Creek Drive</u> four-way stop at BayARTS; relocate segment to new intersection with Wolf Rd. (reduce through traffic at LENSC)





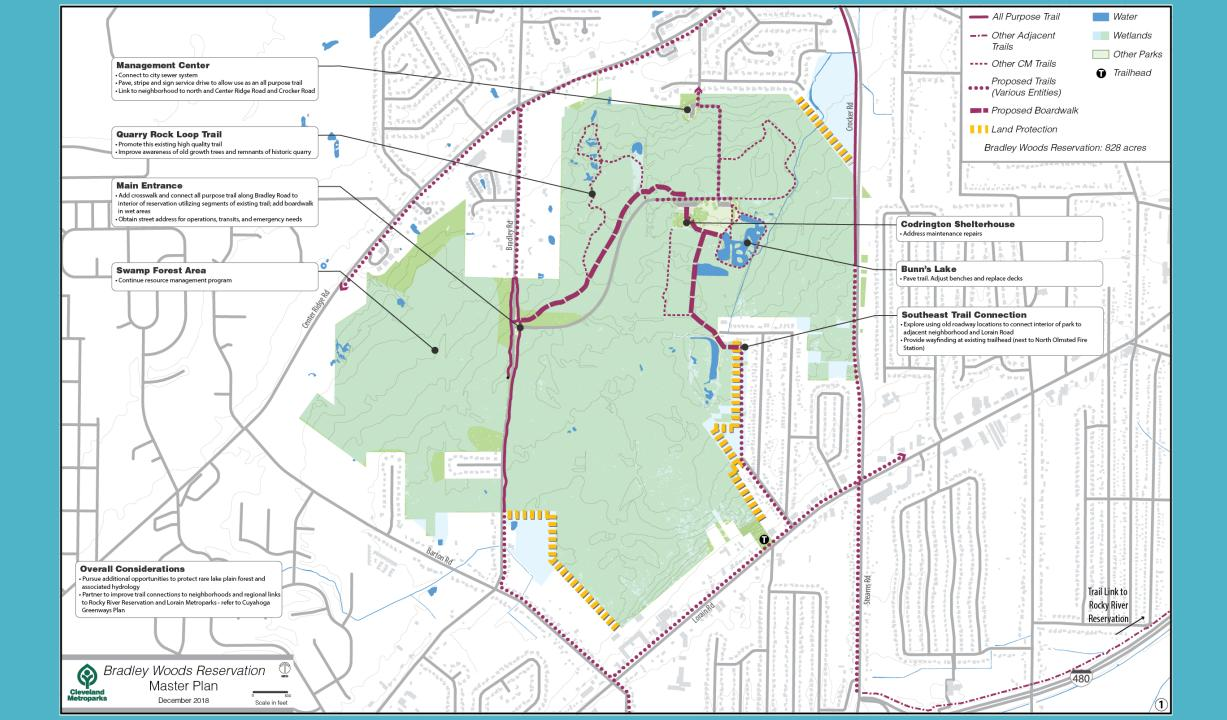


# BRADLEY WOODS Common Themes

High value <u>natural resources</u> - continue education regarding rare swamp forest ecosystem

Improve access for <u>bikes and pedestrians</u> (link to Bradley; potential use of former road as trail (southeast corner)

Refresh Bunn's Lake area with paved trail and upgrades to amenities (benches and deck)





# MILL STREAM RUN Common Themes

Update and improve Wallace Lake facilities

Restoration at **Bonnie Park** 

<u>Trail connections</u> to southwest Cuyahoga County (from Chalet or Royalview) and north from Pawpaw Picnic Area

Supplement parking and add changing areas at **Royalview**; renovate upper shelter area

