

Geospatial Enhancements to Support Park District Initiatives

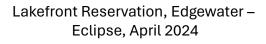
Laura Schuch, PhD April 25, 2024



Geographic Information Systems (GIS) Program Overview


- GIS Team
 - Brandon Garman Cartographer
 - Laura Schuch GIS Manager
 - Shane Elias GIS Specialist
 - Tom Kraft GIS Administrator
- Open-source technology





Collaborate with IT Services, Natural Resources and Marketing





Geographic Information Systems Initiatives

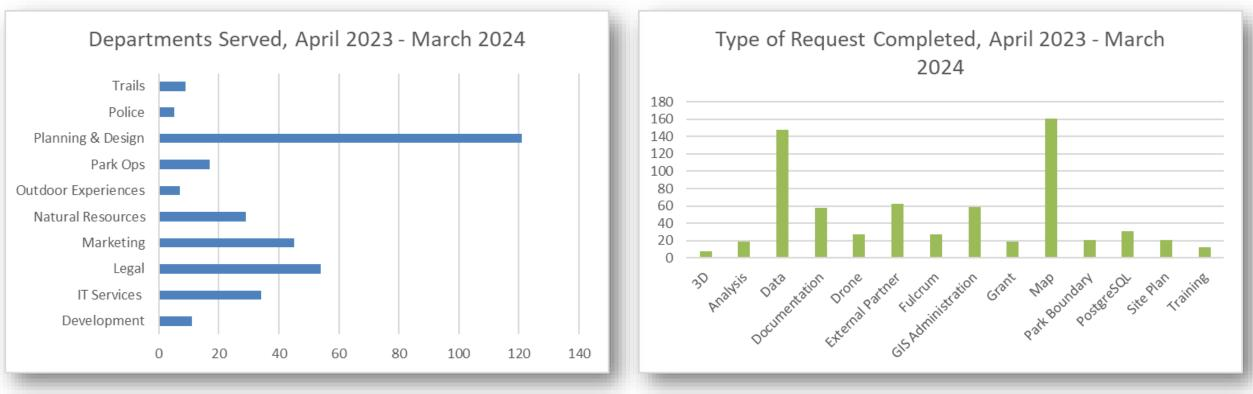
- Utility database design and mapping
- MapStore: GIS data repository, web maps, visualizations
- Enhance access to GIS data across platforms
- Improve yearly update process for Trail Maps
- Training for staff



Rocky River Reservation, Stables – GPS collection of hydrants, April 2024



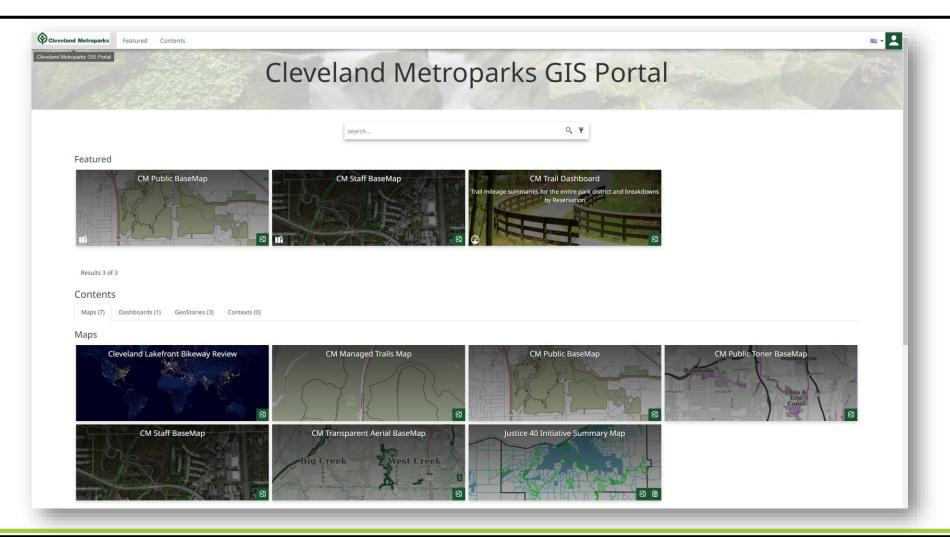
Geographic Information Systems Metrics



Total Requests completed – 422



MapStore



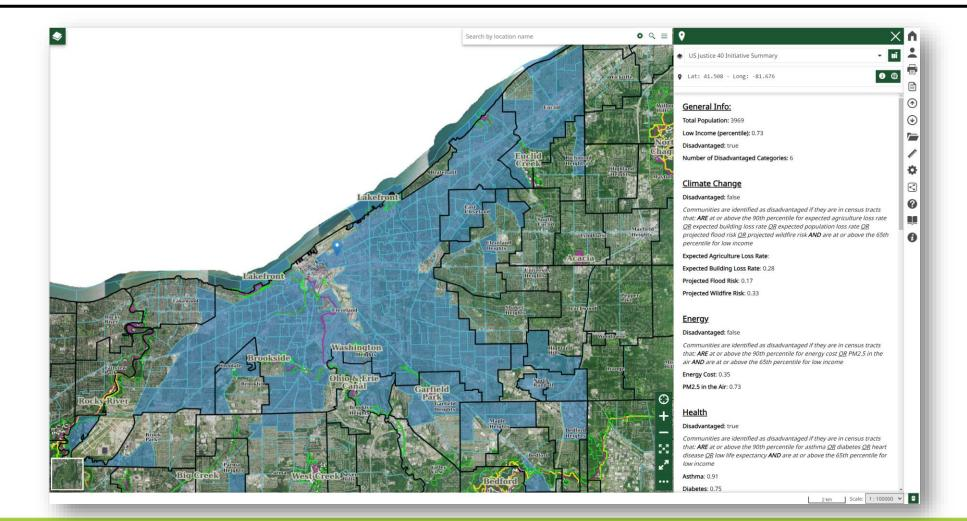


MapStore





MapStore – Justice 40 Initiative Summary Map





Trail Map Committee

- Types / access / location
- Connections tied to spaces
- Improve communication
- Use the map medium as a space
- Experiment / Play / Innovate



maps.clevelandmetroparks.com

Ohio & Erie Canal Reservation

OEC Trail Map, 2022







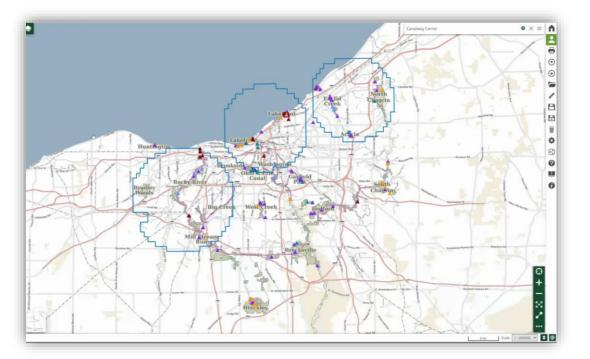
Cleveland Metroparks

Trailview – Inclusive Programs



Geographic Information Systems Future Enhancements

- Integrated GIS applications Fulcrum
- Utility Mapping
- Data sharing with municipalities and utility providers
- MapStore integration of drone imagery / 3D representation



Drone Flight Web Map in MapStore – Ohio and Erie Canal Reservation, Canalway Center

Improve trail representation in virtual spaces



Drone Program

Pilots

- Planning & Design / GIS Laura Schuch, Shane Elias
- IT Services Noah Utterback, Rachel Yurkovich, Tyler Smith*
- Natural Resources Stu Davis
- Marketing Joe Thompson

Support

- IT Services Abigail Zemrock, Anthony Joy
- Natural Resources Jenn Grieser, Erik Shaffer
- Marketing Eric Hewitt, Tim Long
- Police Officer Hodge, Officer Petitti, Officer Gunkelman



Garfield Park Reservation, Garfield Pond, March 2024

*Pilot In training



Drone Program Objectives

- Support Park District needs
- Promote safety and awareness
- Development of pilot skills
- Outreach to promote STEM
- Collaborative innovation



South Chagrin Reservation, Squire's Castle – Eclipse 2024



Lakefront Reservation, Edgewater – Eclipse 2024



West Creek Reservation, Watershed Stewardship Center – Afterschool Program, March 2024



Drone Program Highlights

96 flights completed since April 2023

Documentation

- Portal Request Form
- Flight Planning form
- Onsite Safety Checklist
- Maintenance Record Form
- Request and Deliverables workflow



Hinckley Reservation, Hinckley Lake Spillway, March 2024



Drone Program Future Focus

- Enhance mapping flights
- Expand skills
- Support existing research needs
- Support emerging needs



Garfield Park Reservation, Garfield Pond, February 2024





Geospatial Enhancements to Support Park District Initiatives Laura Schuch, PhD April 25, 2024

